STATE OF WISCONSIN AND SPECIFIED COUNTY FORECLOSURE FILINGS: PERCENT CHANGE, 2000-2011

Prepared by Laura Brown Center for Community and Economic Development University of Wisconsin-Extension

Note: Numbers are displayed as percentages and sometimes small numbers allow for percentages to appear large and deceiving, just consider this when looking at the graphic.

ADAMS



ASHLAND



BARRON



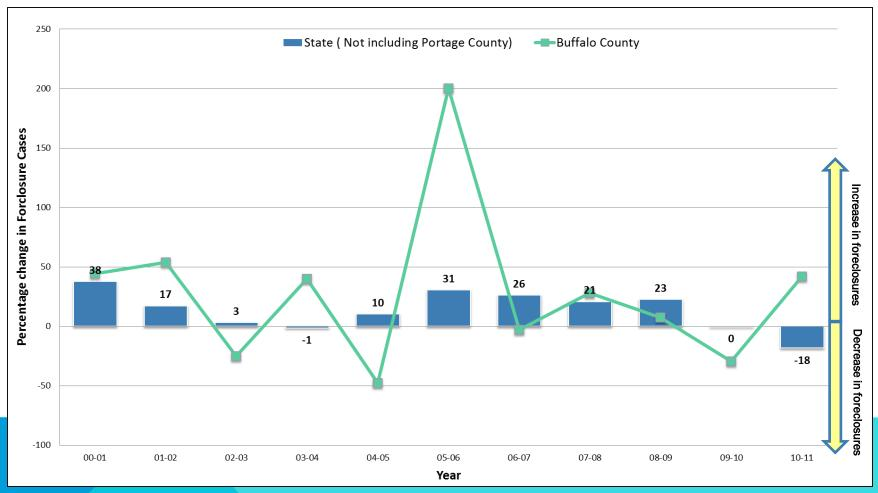
BAYFIELD



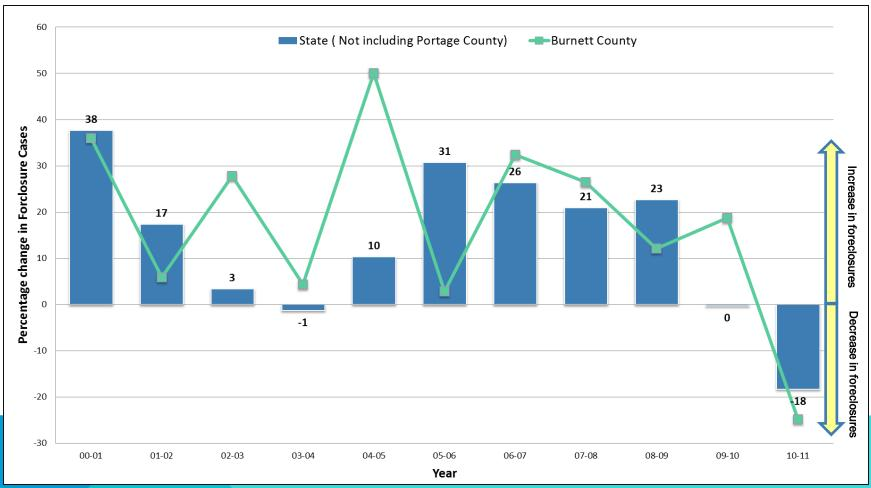
BROWN



BUFFALO



BURNETT







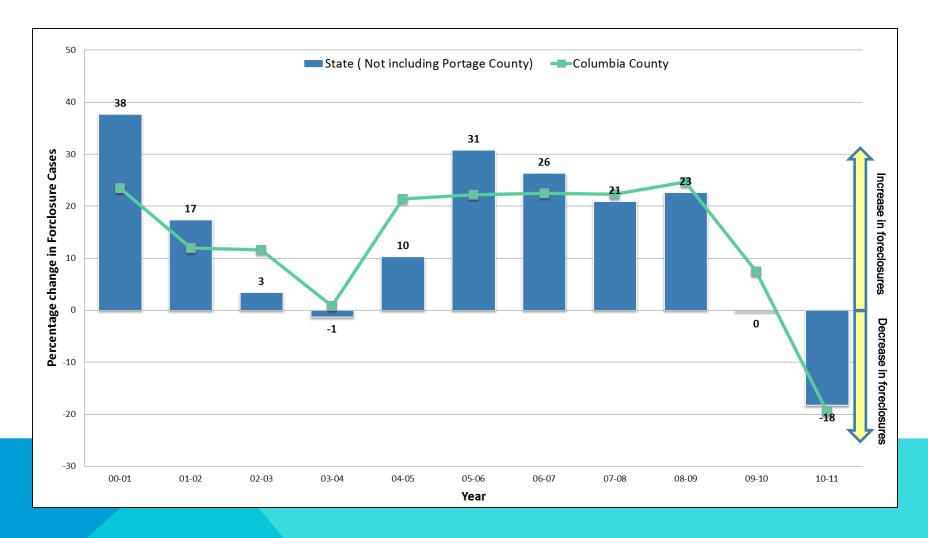
CHIPPEWA



CLARK



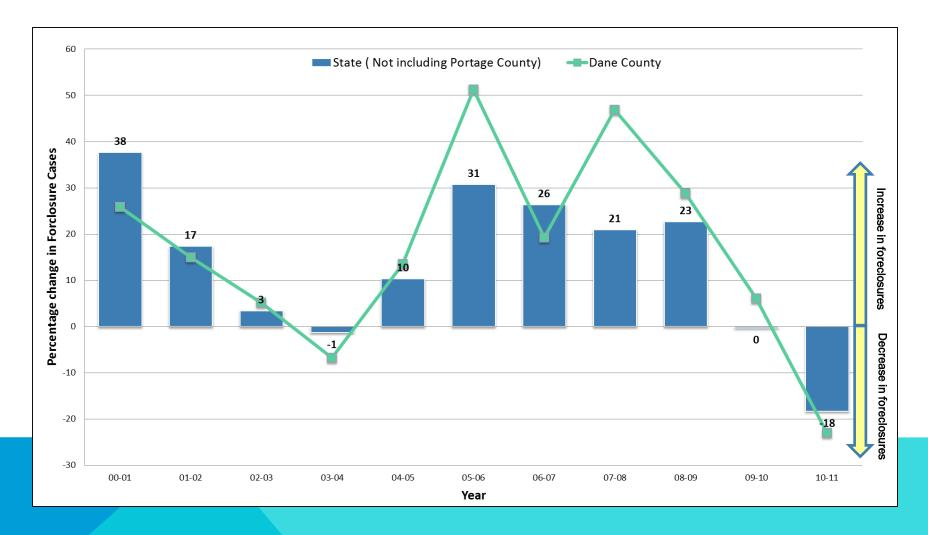
COLUMBIA



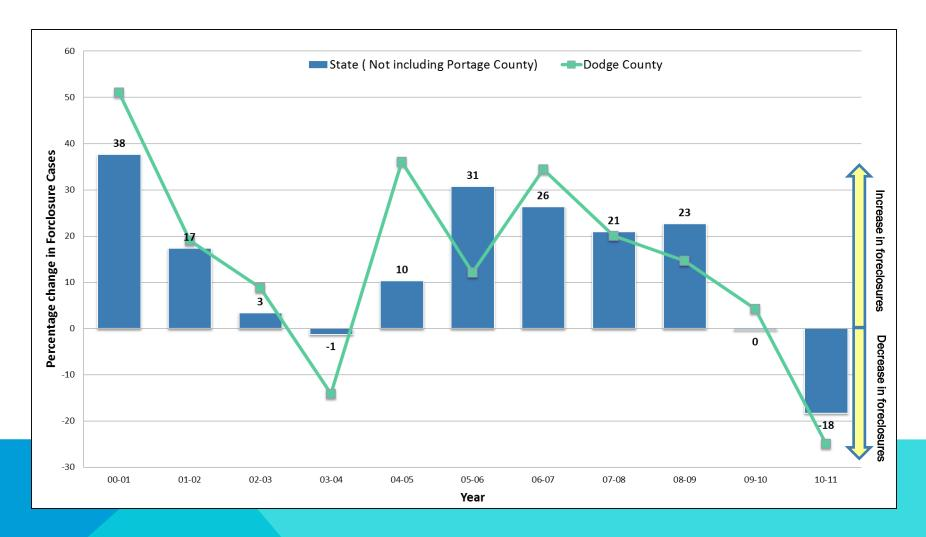
CRAWFORD



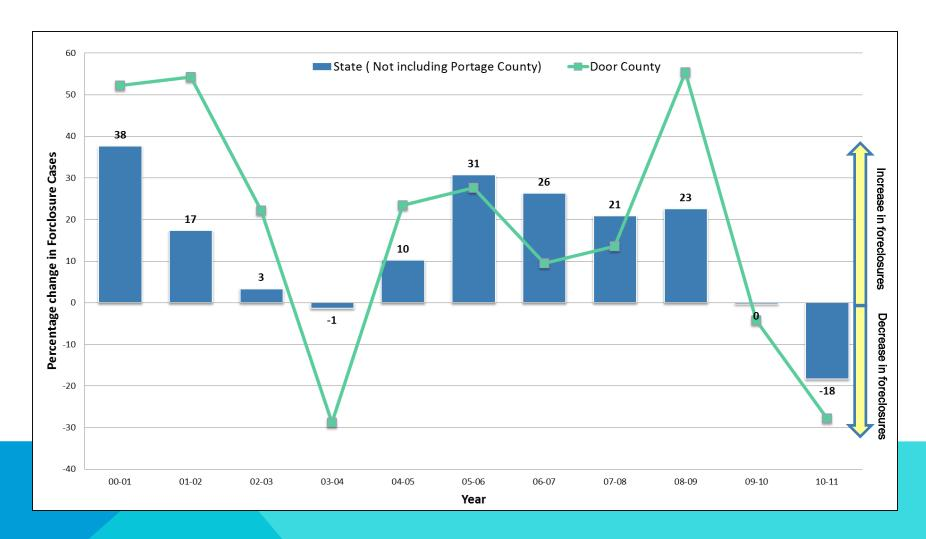
DANE



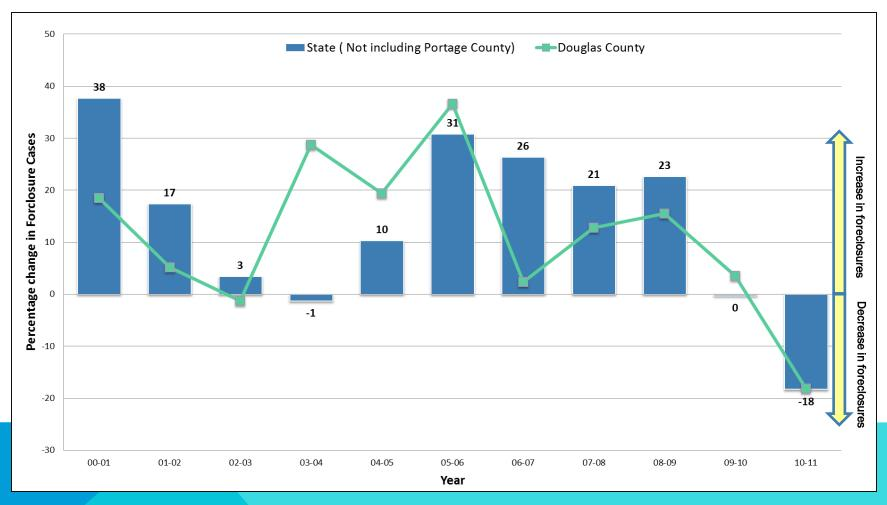
DODGE



DOOR



DOUGLAS



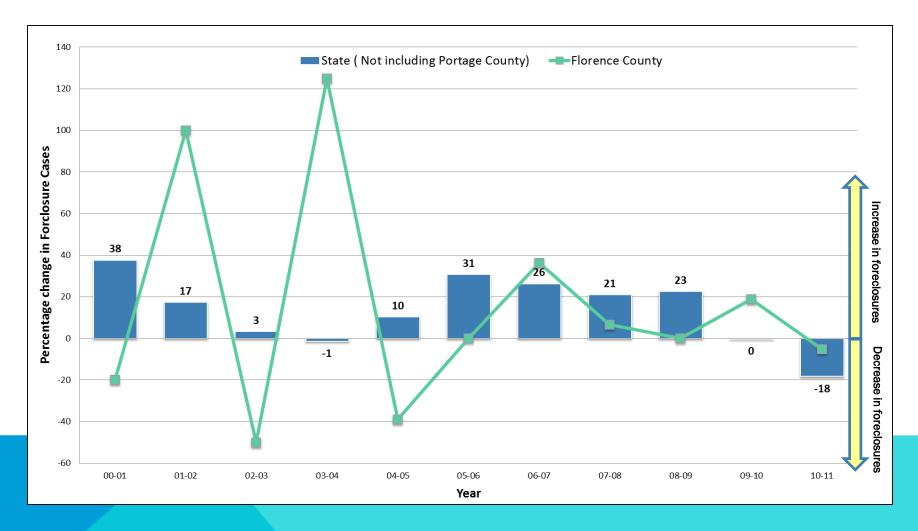
DUNN



EAU CLAIRE



FLORENCE



FOND DU LAC



FOREST



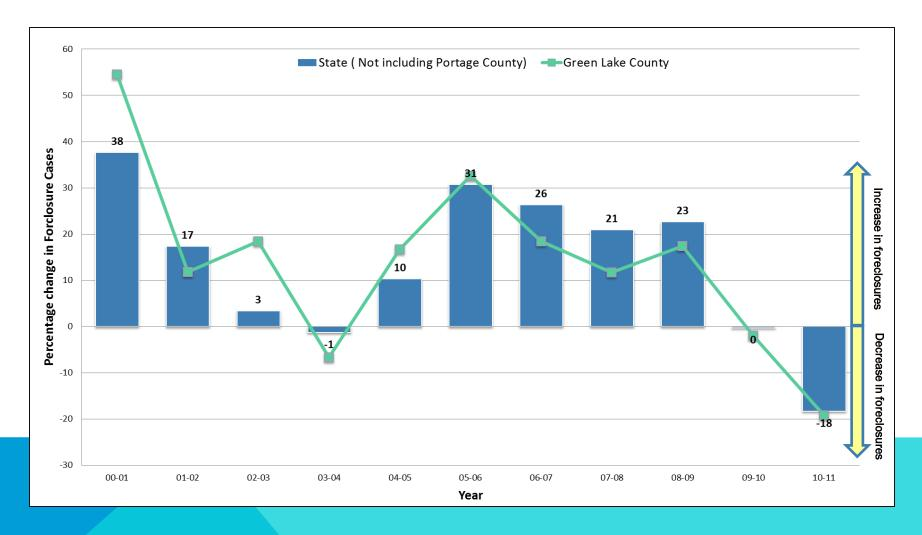
GRANT



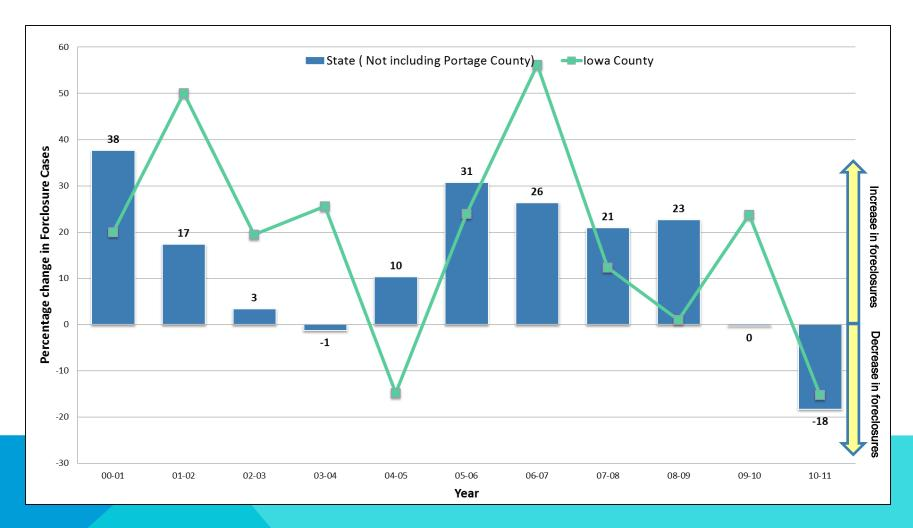
GREEN



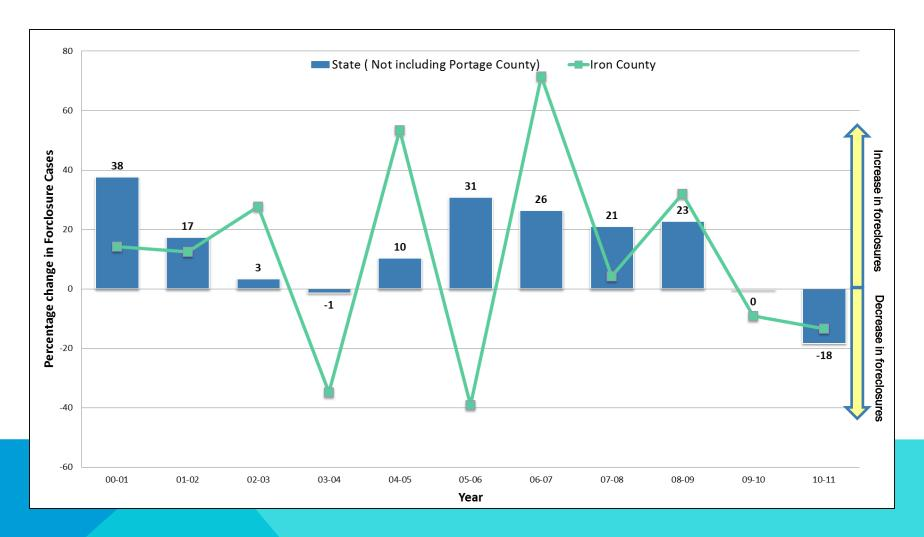
GREEN LAKE



IOWA



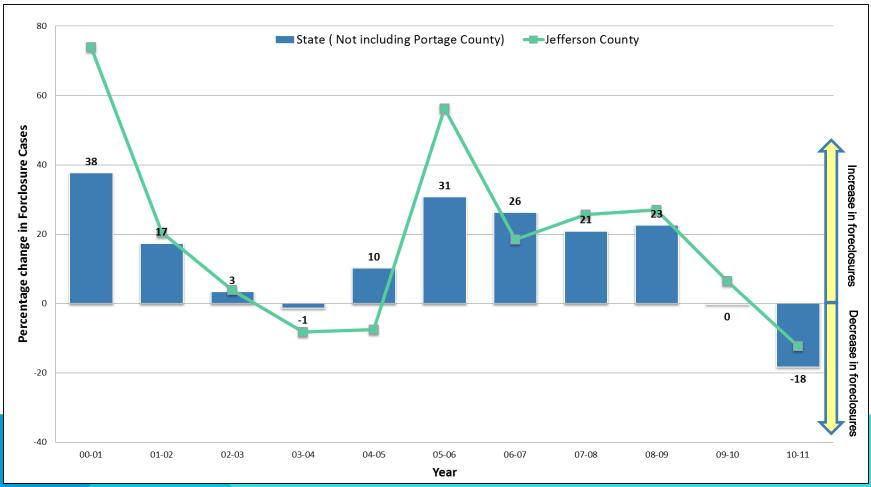
IRON



JACKSON



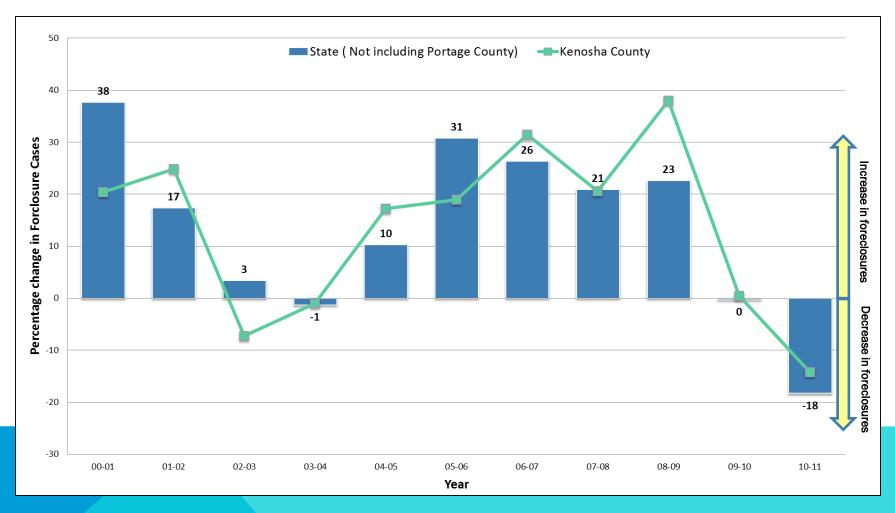
JEFFERSON



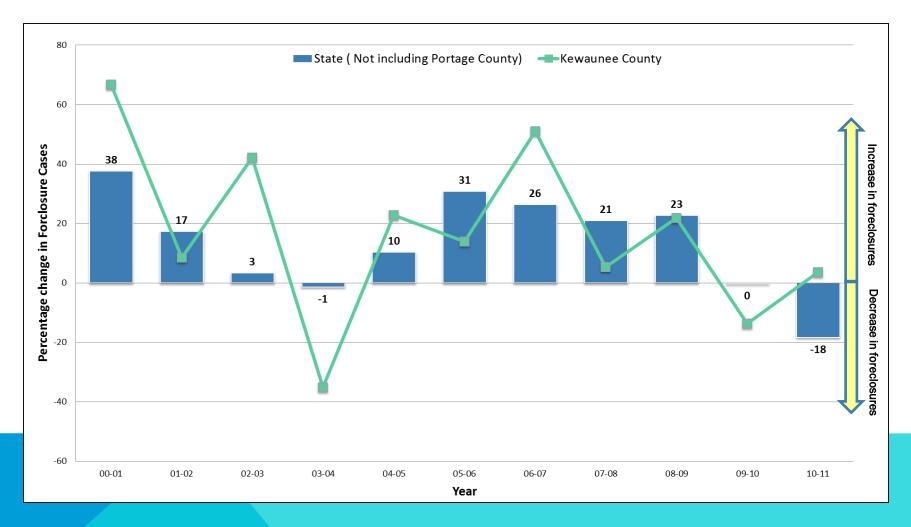
JUNEAU



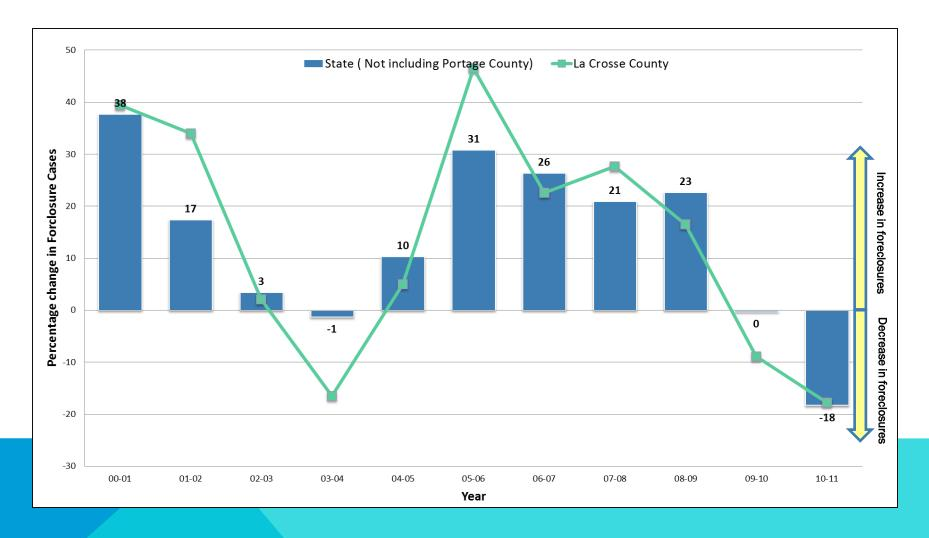
KENOSHA



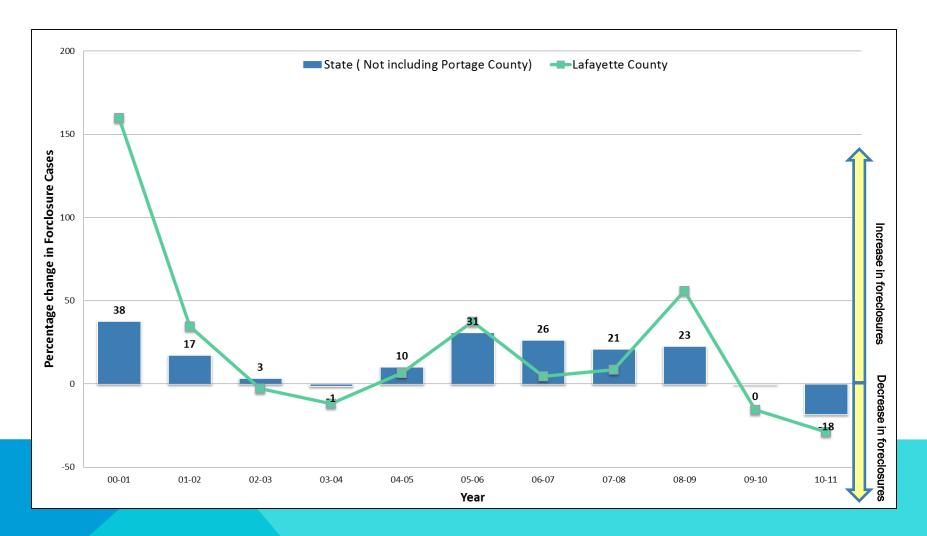
KEWAUNEE



LA CROSSE



LAFAYETTE



LANGLADE



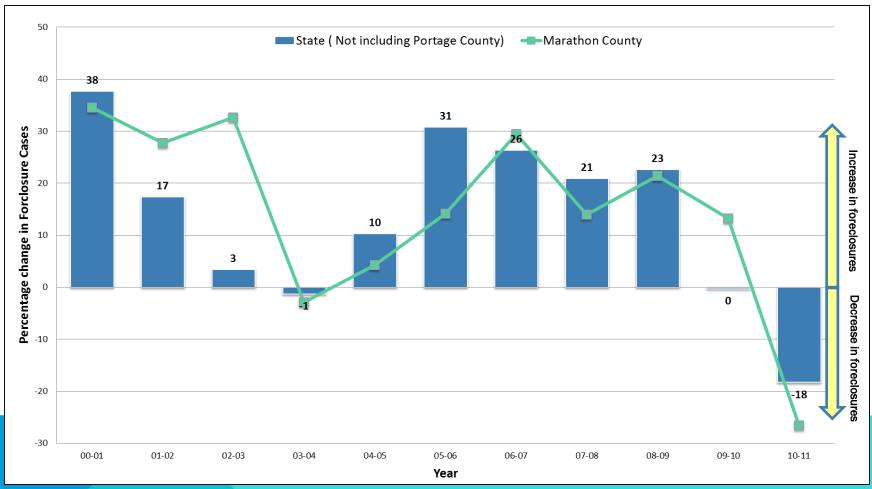
LINCOLN



MANITOWOC



MARATHON



MARINETTE



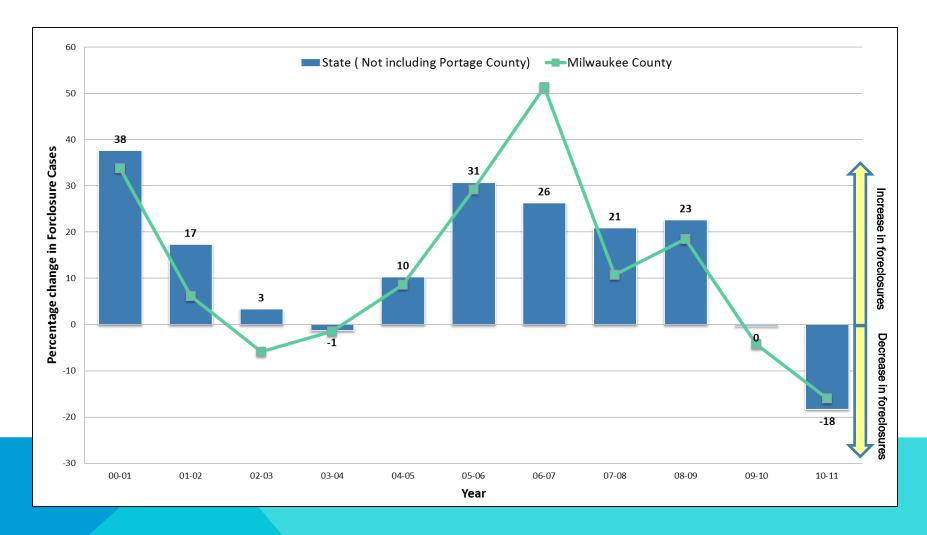
MARQUETTE



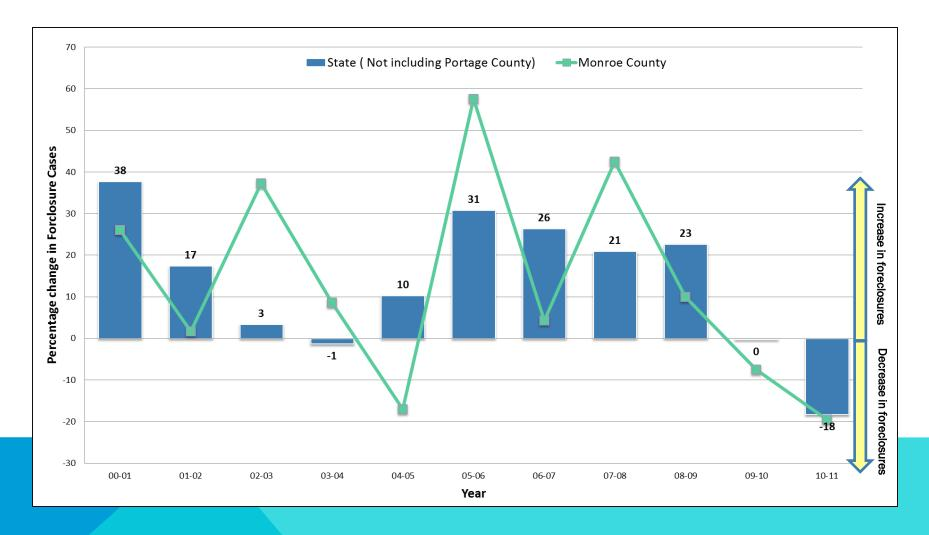
MENOMINEE



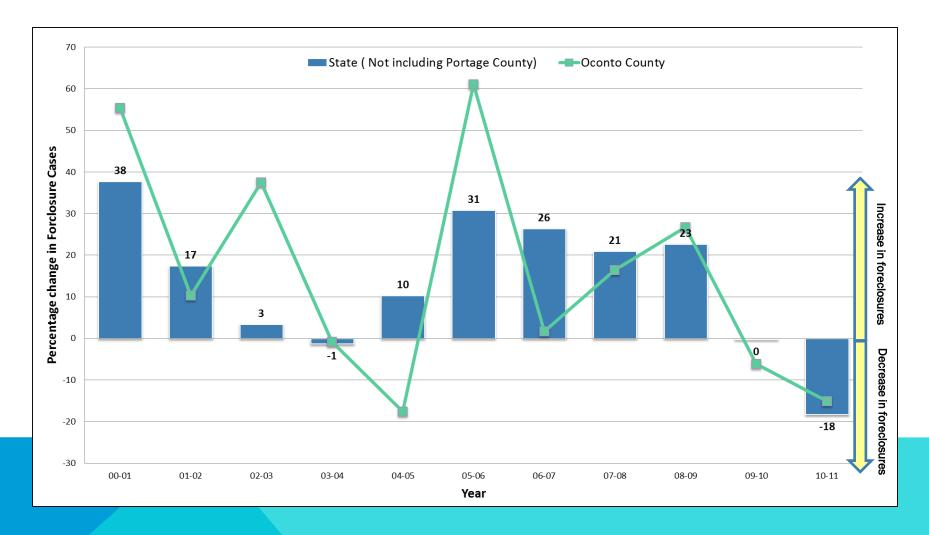
MILWAUKEE



MONROE



OCONTO



ONEIDA



OUTAGAMIE



OZAUKEE



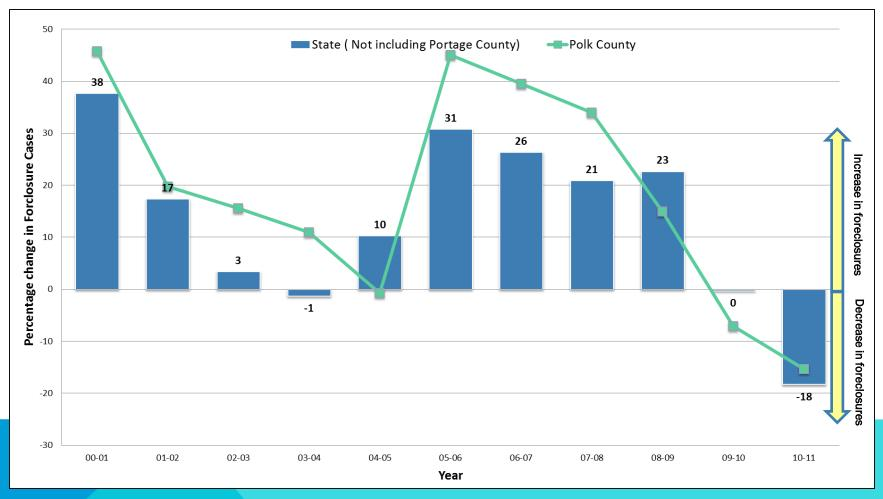
PEPIN



PIERCE




POLK





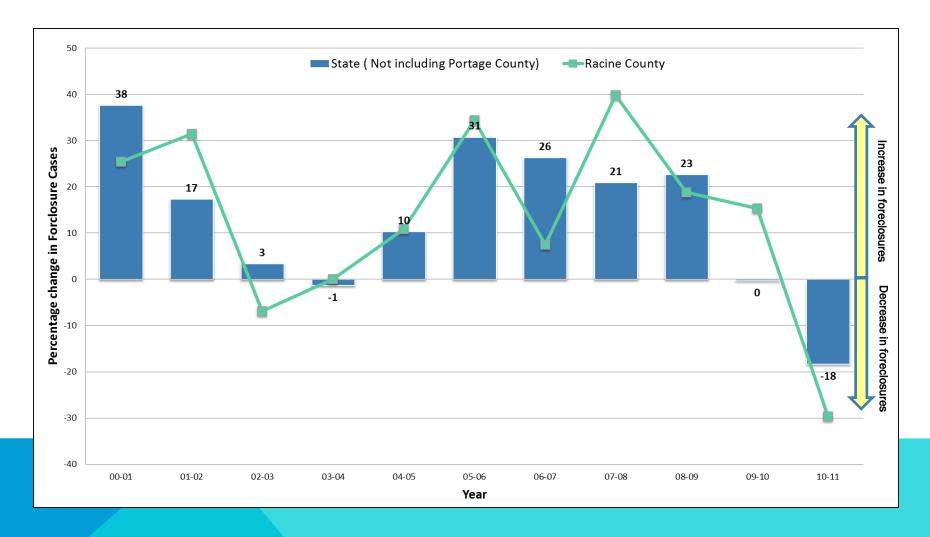
Incomplete Data.



PRICE



RACINE



RICHLAND



ROCK



RUSK



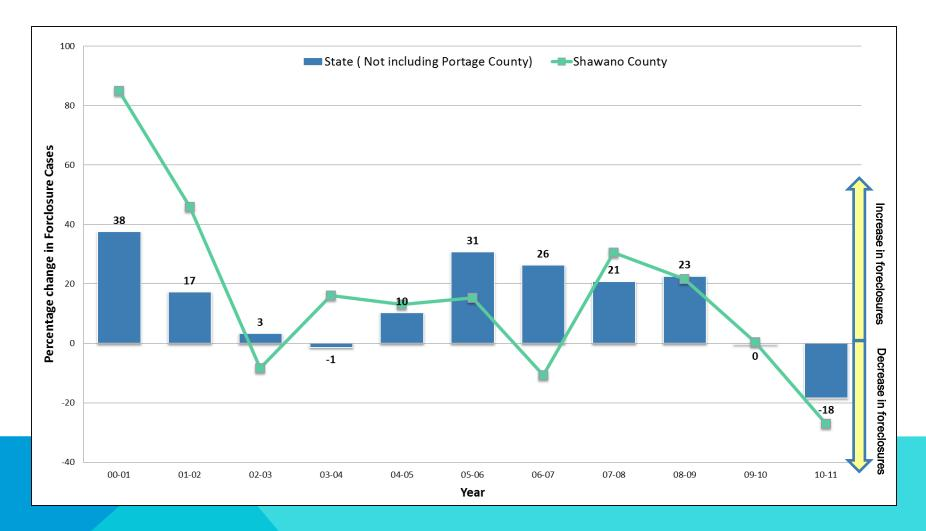
SAUK











SHEBOYGAN



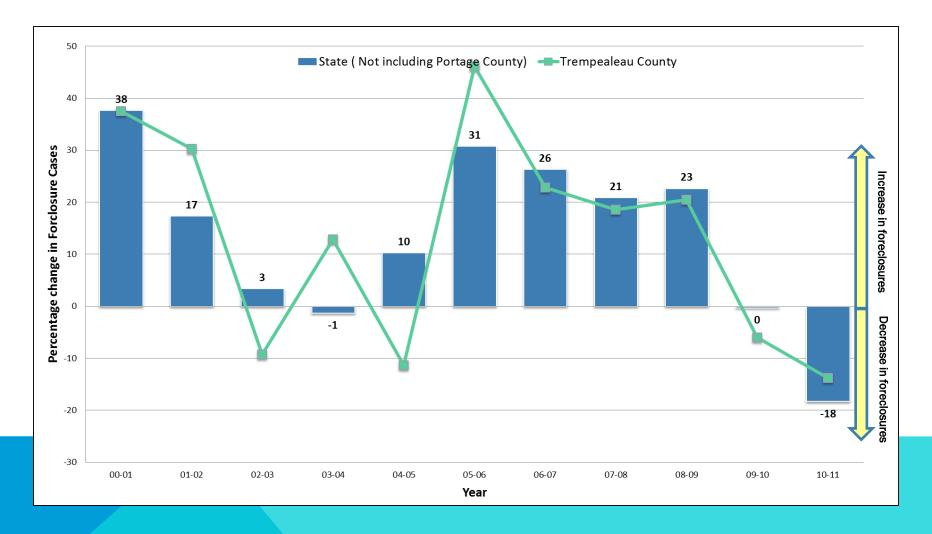
ST. CROIX



TAYLOR



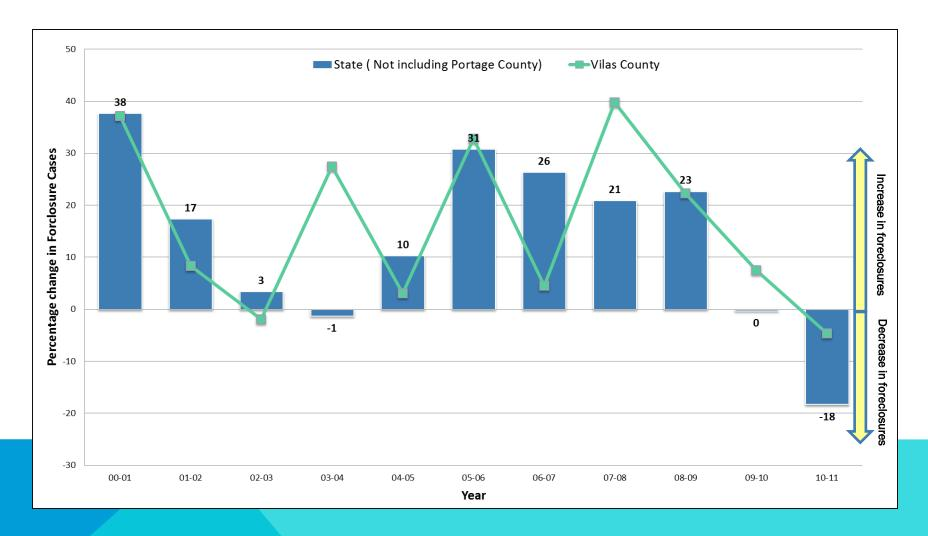
TREMPEALEAU



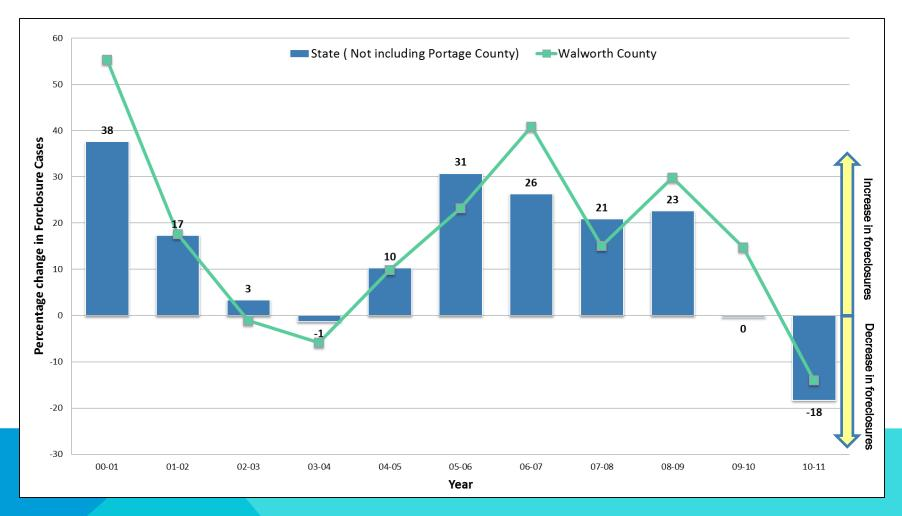
VERNON



VILAS



WALWORTH



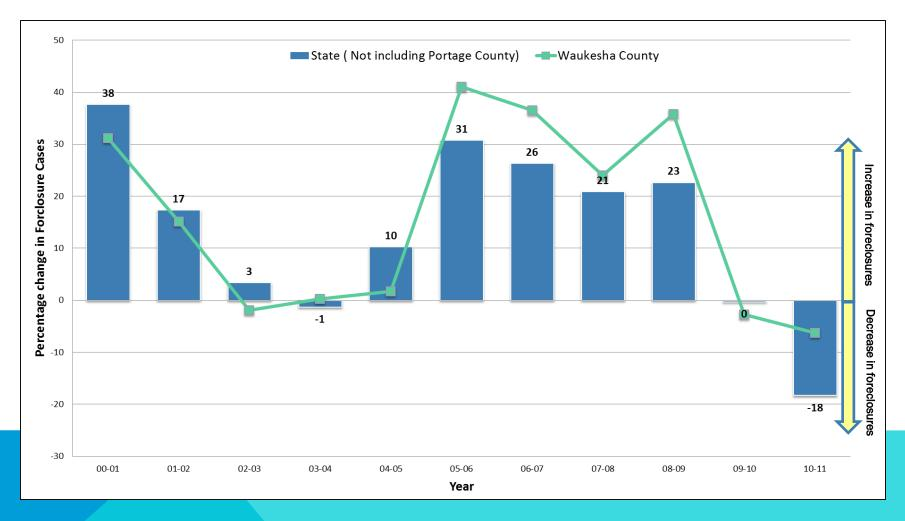
WASHBURN



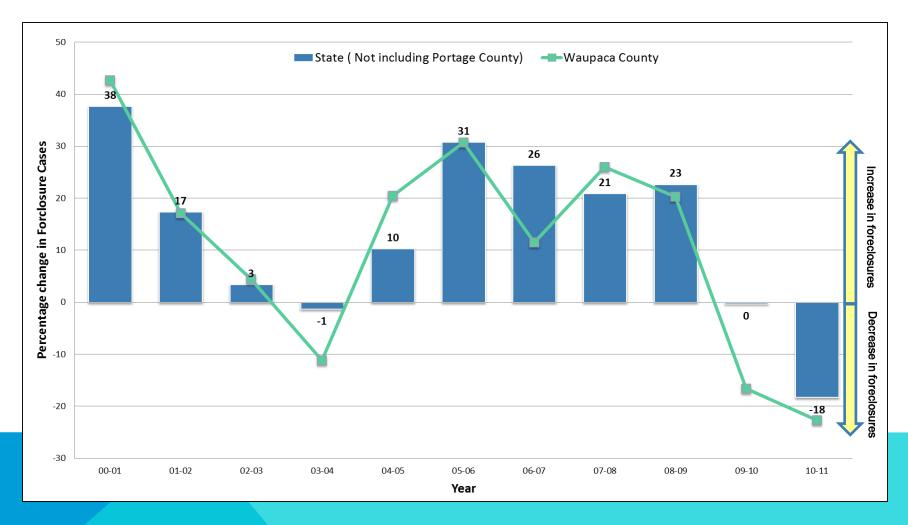
WASHINGTON



WAUKESHA



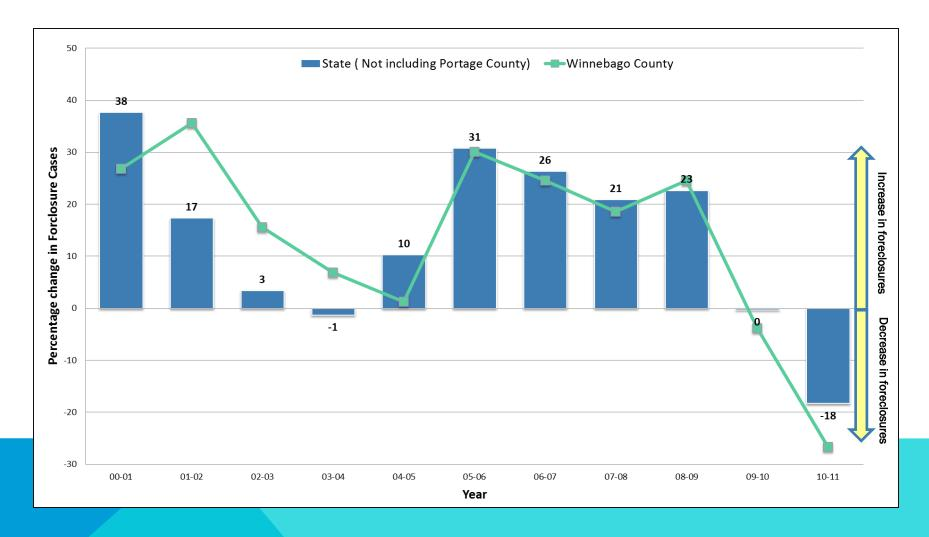
WAUPACA



WAUSHARA



WINNEBAGO



WOOD

