
# Lakes and Wetlands and the Economy of Vilas County







### Outline

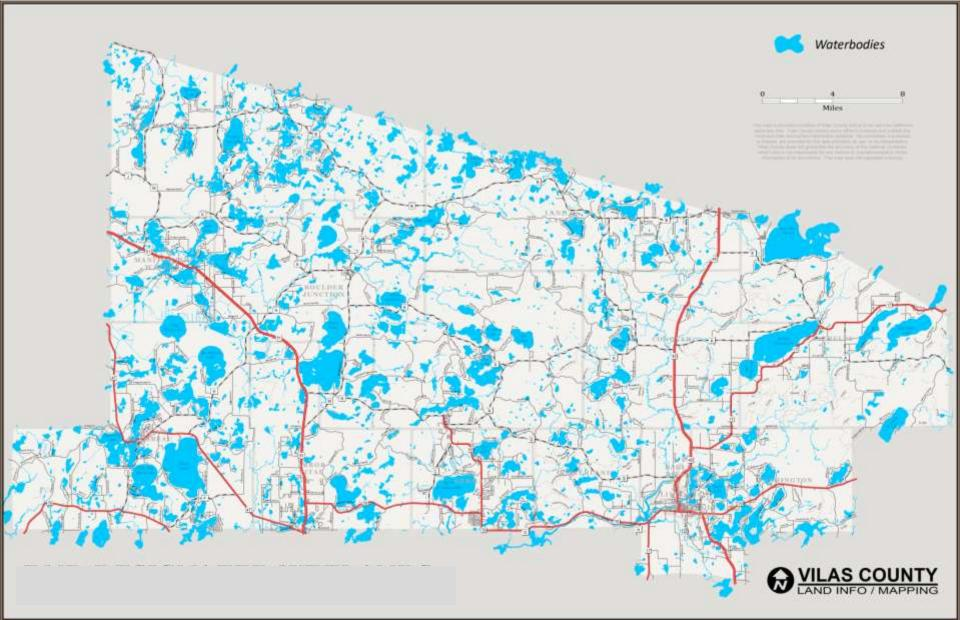
- The aquatic habitats of Vilas County
- The economic value of those aquatic habitats
- How the Vilas County Land & Water Conservation fits in to the picture



## Water Facts — Vilas County Lakes and Streams

- 1320+ Lakes
- Headwaters of 4 Big Rivers including the Wisconsin and Chippewa Rivers
- Surface waters (lakes & streams) = 102,276 acres, or 15.6% of land area
- The Northern Highlands Ecological Landscape has one of the highest concentrations of naturally formed lakes <u>IN THE WORLD</u>

### The surface waters of Vilas County




### Water Facts – Vilas County Wetlands

Wetlands (> 2 acres) = 121,258 acres, or 18.5%
 of land area


Wetlands (< 2 acres) = ? acres, but very</li>

important!

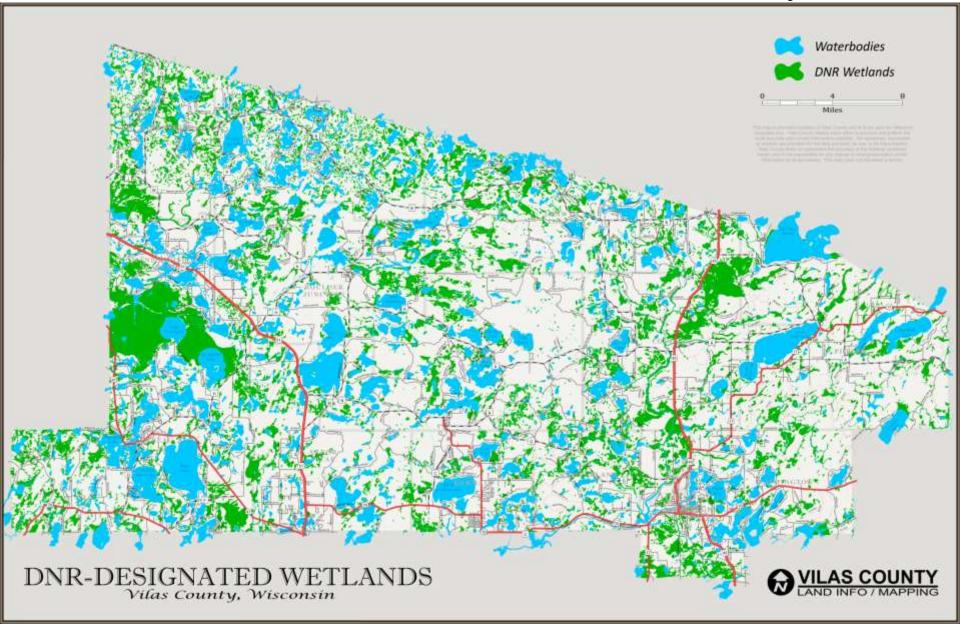




### The surface waters of Vilas County



#### The surface waters + wetlands of Vilas County



### Water Facts - Vilas County

15.6% (surface waters) + 18.5% (mapped wetlands)

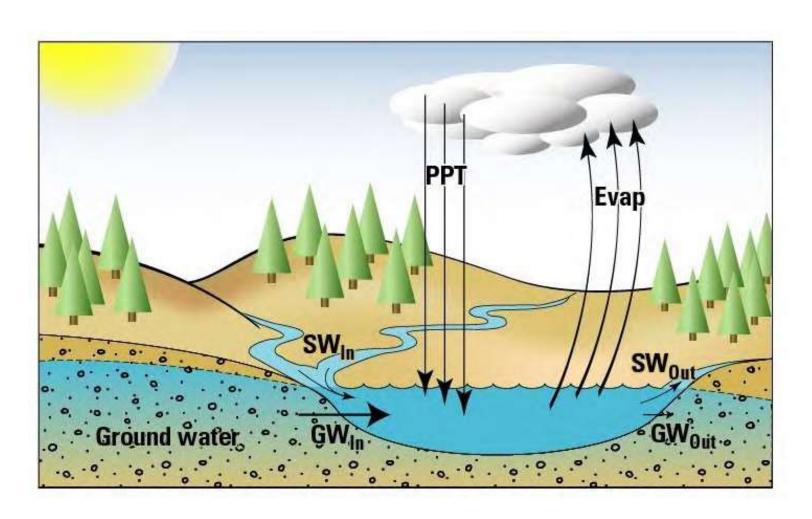
= 34% of Vilas County is WET



### Water Facts – Vilas County Groundwater

- •All water is groundwater!
- •Groundwater moves in and out of surface water all the time.
- Quantity and quality of ground water affects quantity and quality of surface water.
- •Groundwater is the source of drinking water for everyone in Vilas County

## Rain & Snow are the source of water in Vilas County



### How it ties together

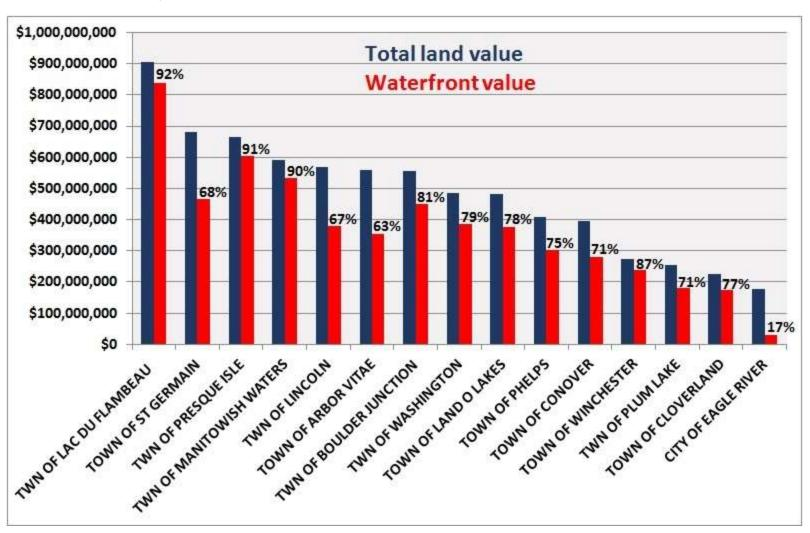
- All water is ground water = all the water is tied together
- Wetlands are the kidneys of the water system.
   They percolate water into the ground, as well as filter out pollutants
- People desire clean water to swim and fish in, play and live on.

### Sources of Economic Value

- Property Values
- Tourism Spending
- Recreation/Use Values



## Assessed Value of waterfront property in Vilas County as a percent of each town total in 2013.



# Assessed Value of waterfront property in Vilas County as a percent of all properties in 2013

	On Water Value	Total Value	%
VILAS COUNTY WHOLE	\$5,595,742,600	\$7,228,815,700	77.41%



### Visitor spending based on population

County	2013 (Millions)	Population	Per capita direct spending
Sauk County	\$888.5	58,261	\$15,250.34
Door County	\$299.0	28,200	\$10,602.84
Vilas County	\$203.1	22,379	\$9,075.47
Adams County	185.7	20,875	\$8,895.81
Oneida County	\$197.0	36,779	\$5,356.32
Walworth County	\$477.8	101,007	\$4,730.37

### Visitor Spending Regionally

County	2013 (Millions)	Population	Per capita direct spending
Forest County	\$11.8	9,304	\$1,268.27
Iron County	\$18.9	5,916	\$3,194.73
Oneida County	\$197.0	36,779	\$5,356.32
Vilas County	\$203.1	22,379	\$9,075.47



# Visitor Spending – Vilas County

Vilas County – has the 3<sup>rd</sup> highest tourism intensity in Wisconsin. (Jobs based on tourism - 2011).

### Water Facts – Vilas County

### Seasonal Homes

The 2010 US Census estimates 61.5% of homes in Vilas County are classified as seasonal – a higher percentage than any other county in Wisconsin.

 How much do seasonal homeowners spend locally?

## **Estimated** Spending by Northwoods Seasonal Home **Owners**

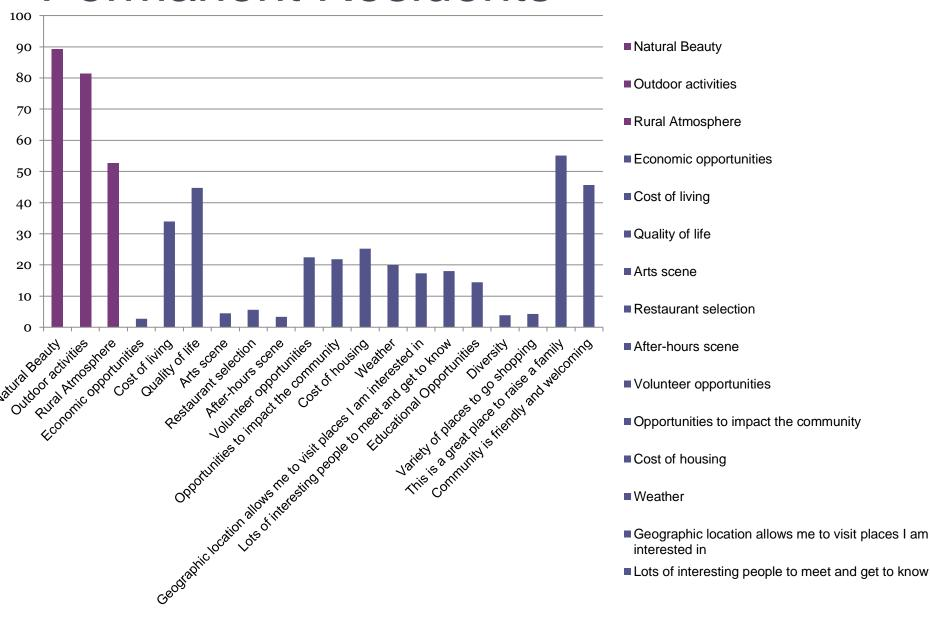
Category	Daily Expenses
Construction	\$12.48
Fishing/Boating	\$4.57
Medical Care	\$4.24
Dining	\$8.33
Groceries/Liquor	\$13.25
Gas	\$6.15
Shopping	\$5.20
License	\$1.02
Other (Cleaning, Maintenance, Communication)	\$16.06
Total	\$74.18

Source: University of Wisconsin-Whitewater, Economic Impact Study, "Broadband and Vacation Properties", Wisconsin" August 2014

## Estimated Spending by Northwoods Seasonal Home Owners

- 15,458 Seasonal Homes in Vilas (2010 Census) that spend an estimated \$74.18 per day when occupied.
- $15,458 \times $74.18 = $1,146,674 \text{ per day}$
- If Seasonal Home Owners spend 60 days a year here; \$1,146,674 x 60 = \$68,800,440 to Vilas
   County Economy

### Permanent Residents



Lots of interesting people to meet and get to know

### Conclusion...

- The water is a primary reason that:
  - Tourists visit here
  - Families purchase second homes here
  - Locals stay here
  - People retire here
  - Businesses locate here

**Healthy Lakes = a Healthy Economy!** 

# Healthy Lakes are Critical to the Northwoods Economy

- Lakefront property owners and lake users contribute significantly to the local economy.
- The economy of the Northwoods is dependent on people wanting to live and recreate in the most <u>lake</u> rich area in the United States!
- If lake and stream water quality deteriorates, waterfront property values will also erode, resulting in the tax base shifting to off water properties.

## Assessed Value of waterfront property in Vilas County as a percent of each township total in 2013.

Township	On Water Value	Total Value	%
TWN OF LAC DU FLAMBEAU	\$837,404,400	\$906,211,600	92.41%
TWN OF PRESQUE ISLE	\$604,272,300	\$664,408,100	90.95%
TWN OF MANITOWISH WATERS	\$533,003,400	\$592,339,300	89.98%
TOWN OF WINCHESTER	\$237,039,000	\$272,004,600	87.15%
TWN OF BOULDER JUNCTION	\$451,411,200	\$555,879,000	81.21%
TWN OF WASHINGTON	\$385,044,800	\$484,828,100	79.42%
TOWN OF LAND O LAKES	\$376,102,300	\$481,601,300	78.09%
TOWN OF CLOVERLAND	\$174,259,600	\$226,315,700	77.00%
TOWN OF PHELPS	\$304,036,400	\$407,069,500	74.69%
TOWN OF CONOVER	\$281,411,500	\$394,814,400	71.28%
TWN OF PLUM LAKE	\$182,213,700	\$255,916,900	71.20%
TOWN OF ST GERMAIN	\$464,398,200	\$682,293,100	68.06%
TWN OF LINCOLN	\$380,571,500	\$568,367,300	66.96%
TOWN OF ARBOR VITAE	\$354,810,300	\$559,314,500	63.44%
CITY OF EAGLE RIVER	\$29,764,000	\$177,452,300	16.77%