
# Plan Commission Workshop





Rebecca Roberts
Center for Land Use Education
UW-Stevens Point/Extension



#### **Presentation Outline**

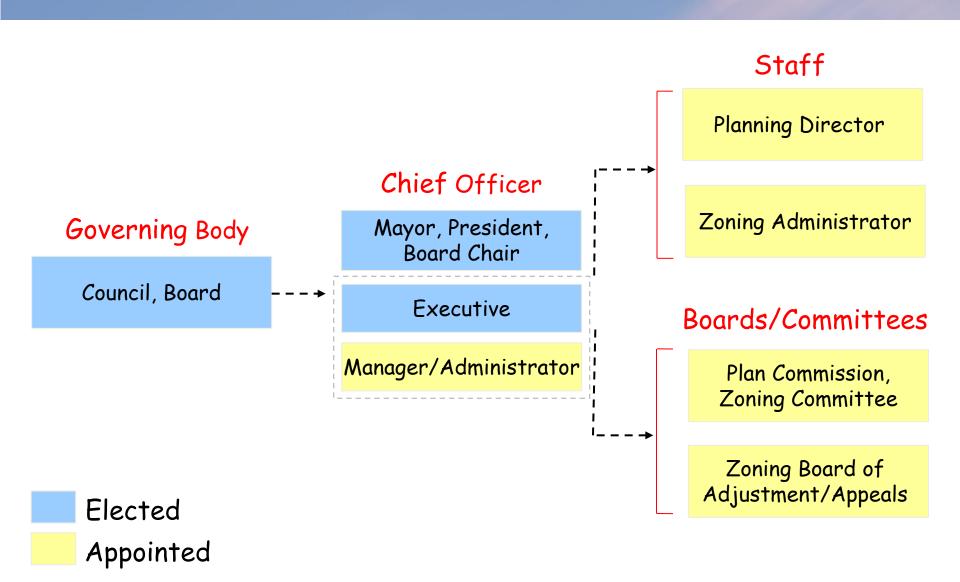
#### Plan commission roles and responsibilities

- ✓ Planning and plan implementation
- ✓ Development review conditional use, rezone, plat review
- Referrals and advisory recommendations

#### Procedural responsibilities

- ✓ Open meetings, public hearings, site visits
- ✓ Making and recording decisions
- Impartial decision makers and recusal

#### Local Government Structure



#### Let's Review: who does what?

Governing Body

Plans, ordinances, amendments

Conditional use permits?

Plat review?

Zoning Administrator

Simple zoning permits

Plan Commission

Policy Recommendations

Conditional use permits?

Plat review?

Zoning Board

Conditional use permits?

Variances

Administrative appeals

Policy-Making

Zoning

Subdivision

# **Community Planning**

- Allows a community to identify, anticipate, balance and decide how to meet its needs
  - preservation of resources and local character
  - targeted economic development and public investments
  - cost-effective delivery of services
  - intergovernmental opportunities
  - and more...
- Fosters predictable and defensible decisions
- Provides a proactive approach to the future

## Types of Community Plans

#### **Functional Plans:**

- Land Use Plan
- Parks & Recreation Plan
- Housing Plan
- Facilities-Infrastructure Plan
- Economic Development Plan
- Disaster-Mitigation Plan
- Transportation Plan
- Transit Plan
- Bicycle & Pedestrian Plan
- Etcetera...

#### **Spatial Plans:**

- Site Plan
- Neighborhood/District Plan
- Regional/Intergovernmental Plan

#### Comprehensive Plan

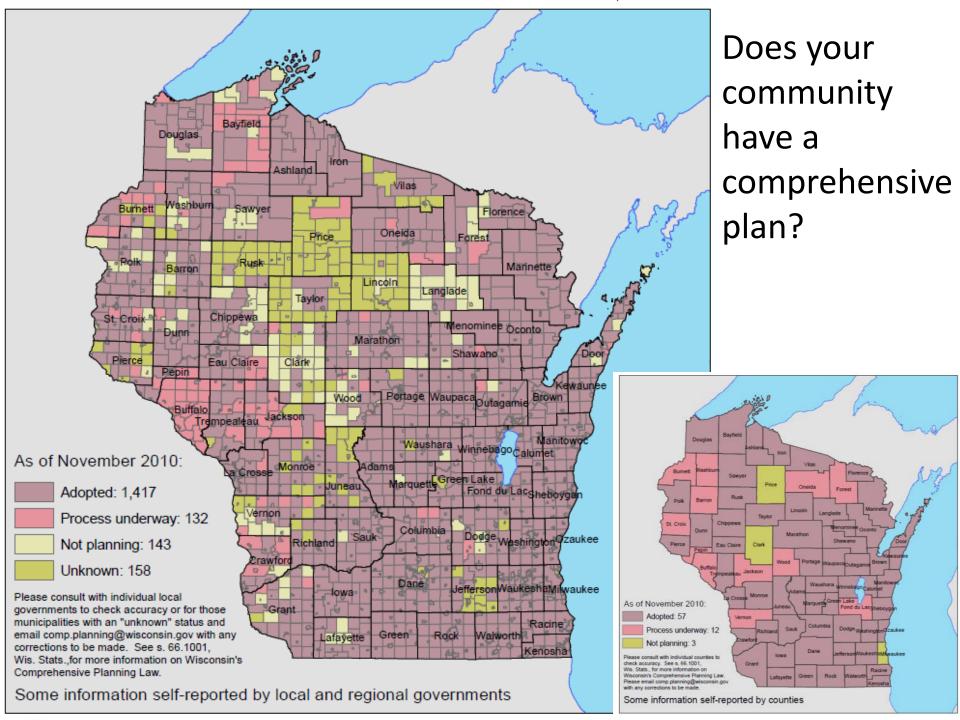
functional and spatial components

"The comprehensive plan is a central organizing umbrella under which other plans, regulations and initiatives exist." – Duerksen, 2009

# Comprehensive Planning

- A Comprehensive Plan must:
  - Address 9 elements
  - Include written procedures for public participation
  - Be widely distributed for review/comment
  - Be adopted by ordinance following public hearing
  - Be updated at least once every 10 years

(Wis. Stat. §66.1001)



- Do local officials and the public have access to your plan (and ordinances)?
  - Post on website
  - Place printed copies in schools, libraries and government offices
  - Hang large-format maps in meeting rooms
  - Provide a copy to plan commissioners and other local officials

- Is the plan easy to understand?
  - Illustrate plan, ordinances and related educational materials with pictures, diagrams and non-technical language
  - Create "landowners guide" to development which includes simplified checklists, timelines, contact information, etc.
  - Prepare glossy, informational brochure summarizing main points

- Do you regularly consult the plan before making major decisions?
  - Rezones, subdivision plats, other land use permits
  - Annexations
  - Investment of public dollars (capital improvements, TIF funds, etc.)
  - Location of infrastructure (parks, roads, sewer, water, etc.)

#### **Consistency Review**

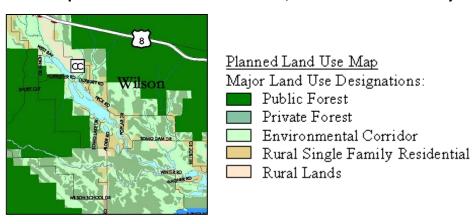
- Beginning Jan. 1, 2010, new or amended zoning, land division and official mapping ordinances must be consistent with the plan
- Consistent means "furthers or does not contradict the objectives, goals and policies contained in the comprehensive plan"

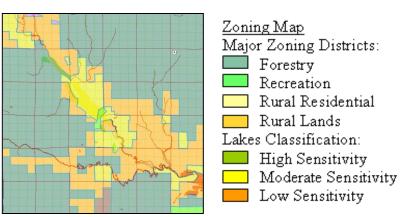
(2009 Wisconsin Act 372)

## Consistency

- Not a literal, exact translation from plan to ordinance
- Ordinance usually includes more detailed maps/text
- Absence of policy does not create an inconsistency
- Plan and supporting ordinances not contradictory

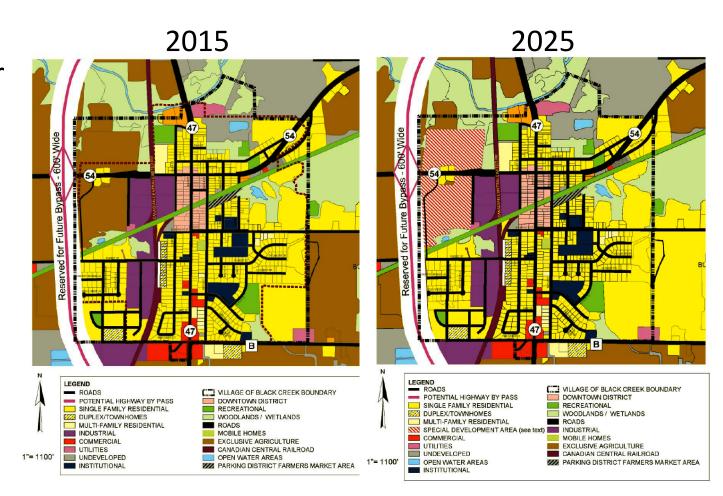
Example: Town of Wilson, Lincoln County





Village of Black Creek – Future Land Use Maps

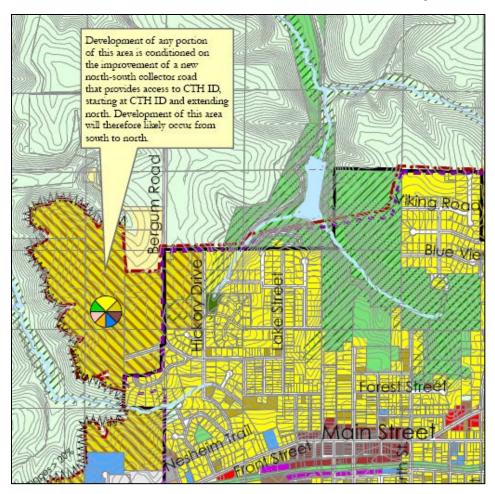
10 and 20 year future land use maps show location, intensity and timing of development



Village of Mount Horeb – Future Land Use Map

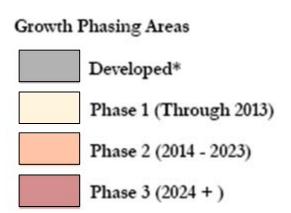
Plan specifies conditions under which growth may occur:

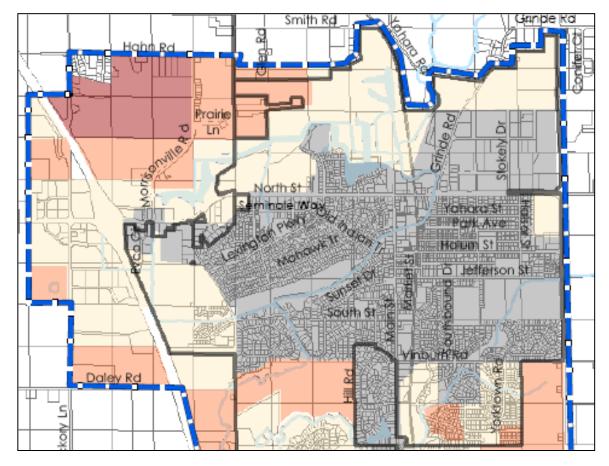
"development of this area is conditioned on the improvement of a new north-south collector road"



Village of DeForest – Growth Phasing Map

Growth phasing map specifies desired timing of development





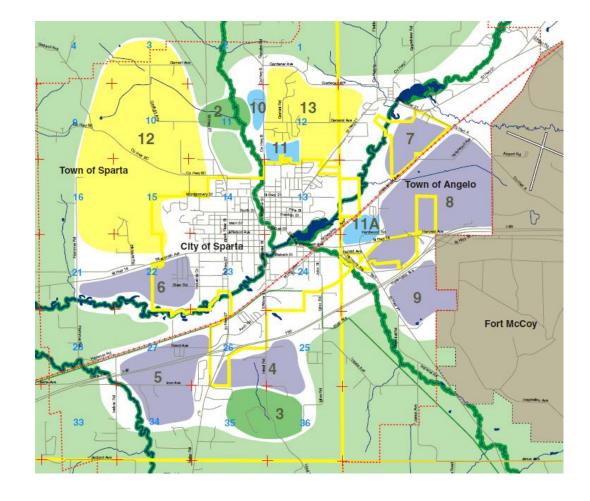
Village of DeForest – "Consistency Matrix"

Future land use categories include zoning district recommendations

Legend  ☑ consistent ☑ potentially consistent ☐ not consistent  Zoning Designation / Future Land Use Designation	Single Family Residential Sewered	Two-Family Residential	Mixed Residential	Planned Neighborhood	Mixed Use Centers
Residential Districts					
RH: Rural Housing					
R-1: Single Family Residential	эc				
R-2: Two Family Residential		x	✓		
R-3: Multi-Family Residential			Эc		
Business Districts					
B-1 Central Business					

City of Sparta – Development Concepts Map

Maps are drawn in "bubble" fashion showing general locations for future development





#### Plan Implementation

- 2009 Wisconsin Act 372 clarified that the comprehensive plan is not a regulation
- Refer to the implementation element for a list of programs, policies, tools, actions and other recommendations to implement the plan

## Plan Implementation

- Identify for each tool:
  - Timeline for implementation
  - Resources required
  - Party responsible for implementation
  - Indicators or measures of success

• Implementation, Town/Village Black Creek

	LAND USE GOAL #1			
Create a healthy, lival	ble community that attracts quality residential and business de	evelopment.		
RELATED ELEMENTS	Supporting Objectives	CHAMPION / PARTNER	POTENTIAL FUNDING SOURCE	MILESTONE DATE
Land Use	Develop connectivity standards within the subdivision and zoning chapters of the Town and Village ordinances to promote better connectivity though the community.	WisDOT	Town and Village Budgets	2009
Economic Development	<ol> <li>Review and revitalize local landscape ordinances to include illustrations and an information brochure to make the ordinance more user-friendly.</li> </ol>	Local Business Community	Town and Village Budgets	2007
Land Use	<ol> <li>Encourage mixed used developments that integrate businesses/services (e.g. schools, offices, parks) and housing in close proximity by revising the Village Zoning Ordinance to allow corner uses (e.g. neighborhood activity centers).</li> </ol>	Developers	Village Budget	2006

#### Implementation Element, City of Oshkosh

For the **Zoning Ordinance** the revisions that were viewed as most important to conduct include:

- a. Creating minimum requirements for open space area and/or recreation facilities for high-density residential development (or require a deposit to a park development fund).
- b. Creating Landscaping requirements for new developments and parking lots.
- Reviewing the minimum lot sizes and setback standards for residential, commercial, and industrial properties.
- d. Reviewing and reducing parking space requirements.
- Reviewing minimum lot sizes and setback standards for shorelands and other natural features.

## Plan Implementation Toolbox

#### Regulatory Tools:

- Zoning
- Official mapping
- Subdivision regulation
- Cluster/conservation design
- Sign ordinances
- Driveway ordinances
- Building and sanitary codes
- Livestock facility siting ordinance
- Stormwater management

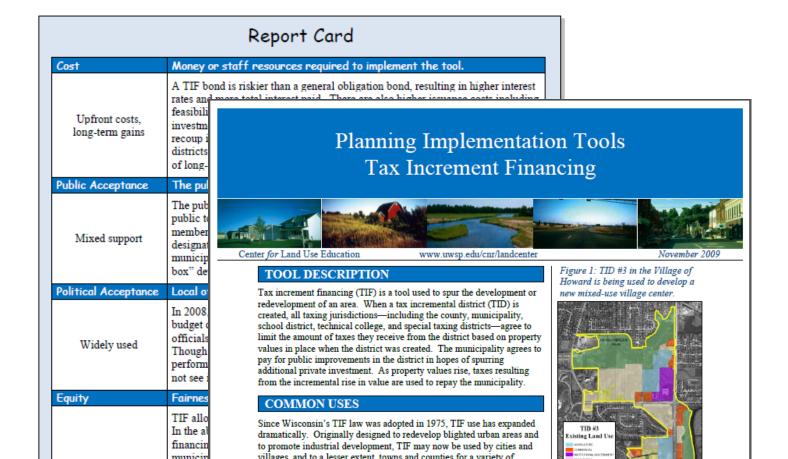
#### **Educational/Voluntary/Fiscal Tools:**

- Pamphlets, brochures and other educational materials
- Public land acquisition
- Land conservation programs
- Purchase or transfer of development rights
- Capital improvement plan
- Impact fees and user fees
- Density bonus
- And many, many more...

#### Recommended Resource

#### Plan Implementation Tool Factsheets

www.uwsp.edu/cnr-ap/clue/Pages/publications-resources/PlanImplementation.aspx



#### **Annual Self-Audit**

- Hold joint meeting with governing body, plan commission, zoning board and staff
- Monitor progress towards plan implementation
- Summarize number and types of rezones, conditional uses, variances, appeals, etc.
- Make recommendations to clarify plan or ordinance language that is unclear, inadequate, overly restrictive or otherwise problematic

- Set timeline and process for reviewing plan and criteria for considering plan amendments
- For example:
  - Amendments considered upon request of landowner, local government, etc.
  - Minor amendments considered annually or semi-annually
  - Major review and rewrite at least once every 10 years (per state statute)

- Same process used to adopt and amend the plan
  - Written public participation procedures
  - Plan distributed for review and comment
  - Class 1 notice provided at least 30 days prior to public hearing
  - Plan commission resolution recommending plan adoption
  - Governing body ordinance adopting plan

(Wis Stat. 66.1001(4))

#### Recommended Resource

#### Sample Documents for Comprehensive Plan Amendments

- ✓ Southeastern Wisconsin Regional Planning Commission, June 2010
- www.sewrpc.org/SEWRPC/communityassistance/ EducationalServices2.htm#SmartGrowth

#### Includes:

**Application form** 

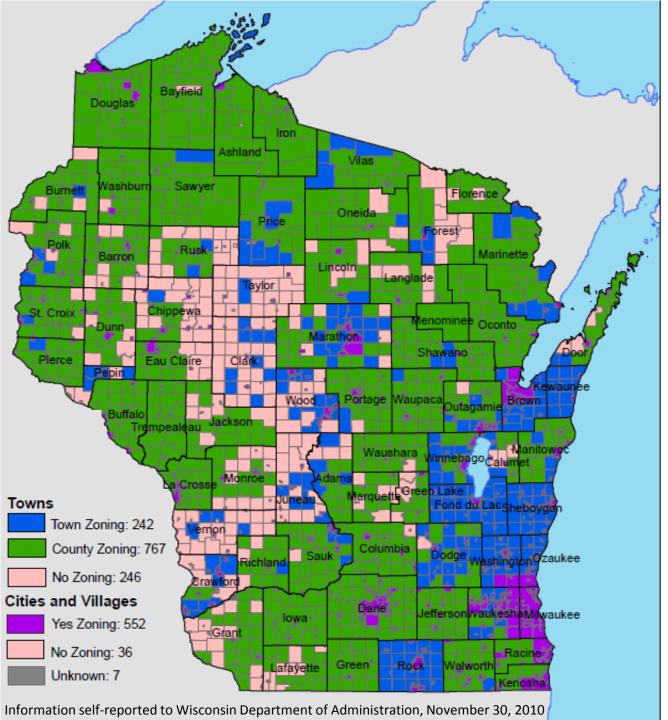
Public hearing notice

Plan commission resolution

Local government ordinance

Sample public participation procedures

	,COUNTY
Date of Plan Adoption:	
Date of Application for Plan Amendm	ent:e the tax key numbers of parcels included in this application:
Attach a legal description and provid	e the tax key numbers of parcers included in this application.
Property Owner's Name:	
Mailing Address:	Signature
Dity:	State: Zip:
City:	
Phone Number:	be obtained in the above space, a "letter of agent status" <u>signed</u> by the property rif (tenant, leaseholder, or authorized agent representing the legal owner) acting of
Phone Number:  Note: If the property owner's signature cannot owner must be submitted if you are an application behalf.	be obtained in the above space, a "letter of agent status" <u>stoned</u> by the property of (terrant, leaseholder, or authorized agent representing the legal owner) acting opening the control of the control
Phone Number:  vote: If his property owner's signature cannot owner must be submitted if you are an application to their behalf.  Applicant's Name (if different than particularly shading Address:	the obtained in the above space, a "letter of agent status" <u>stoned</u> by the property of (timent, lessaholder, or such officed agent representing the legal owner) acting operty owner):
Phone Number:  Vote If the property owner's signature cannot owner must be submitted if you'are an application to the property of the property	be obtained in the above space, a "letter of agent status" <u>stoned</u> by the properly ort (tenart, leaseholder, or authorized agent representing the legal owner) acting of openty owner):
Phone Number:  Vote If the property owner's signature cannot owner must be submitted if you'are an application to the property of the property	to obtained in the above space, a lietter of agent status' alonged by the property and (fernant, leasaholder, or authorized agent representing the legal owner) acting reperty owner):    Signature



# Zoning

#### **Counties**

- Required to administer shoreland/wetland zoning
- May adopt general zoning in unincorporated areas

#### **Towns**

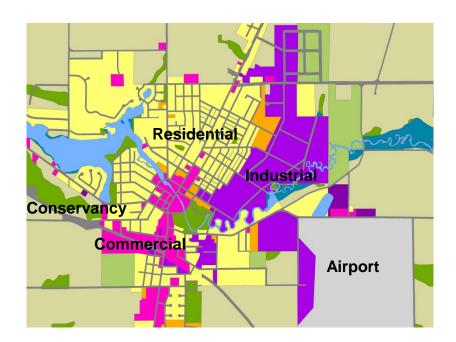
- May adopt general zoning if no county zoning or after adoption of village powers
- May adopt shoreland zoning if more restrictive than county

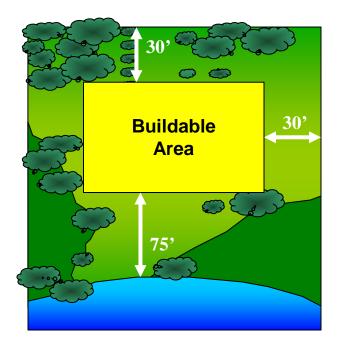
#### Cities/Villages

- May adopt general zoning and extra-territorial zoning (1.5-3 miles of boundaries)
- •May have shoreland or floodplain zoning required in some circumstances

# Zoning

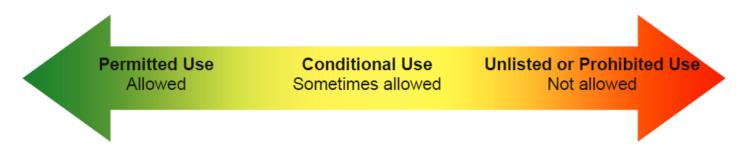
- A zoning ordinance contains 2 parts:
  - Map divides the community into districts
  - Text describes allowable uses and dimensional restrictions (i.e. lot size, density, setbacks, height, etc.)





### Zoning – Allowable Uses

- 1. Permitted Use a use that is listed and <u>allowed by right</u> in all parts of a zoning district (granted by zoning administrator)
- Conditional Use a use that is listed for a district and may be allowed if suited to the location (decided by plan commission, zoning board or governing body)
- 3. Unlisted or Prohibited Use a use that is expressly prohibited or not listed for the district is <u>not allowed</u>



#### Zoning – Conditional Uses

- Discretionary decision may be granted or denied
- Must be listed for the zoning district
- Decision criteria also listed in the ordinance
- Conditions may be attached

### Zoning – Conditional Uses

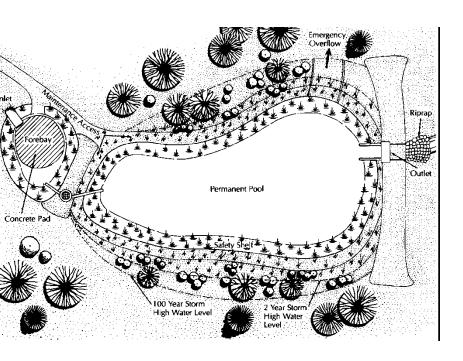
- Permit generally assigned to property, not owner
- Conditions cannot be changed unless permit is revoked or expires
  - Permit may be revoked due to non-compliance
  - Expiration date appropriate for temporary uses such as gravel pit
- In the case of a zoning change, property becomes nonconforming and conditions cannot be enforced

(Hussein v. Germantown BOA, 2011 WI Court of Appeals)

### **Attaching and Tracking Conditions**

- Options for developing conditions:
  - Zoning staff develops generic list of conditions based on common permit requests/situations
  - Zoning staff recommends conditions specific to permit request as part of staff report
  - PC/GB/BOA develops conditions specific to permit request at close of public hearing
  - Some combination of the above

## **Attaching and Tracking Conditions**



#### Conditions must meet 2 tests:

- Essential nexus address expected harmful project impacts
- Rough proportionality be proportional to the extent of those impacts

### **Attaching and Tracking Conditions**

- Options for ensuring compliance:
  - Conditions recorded on deed
  - Compliance reporting by owner as condition of permit (required on periodic basis or upon sale of property)
  - Zoning staff maintains database and periodically checks for enforcement
  - Cash or surety bond for projects involving significant capital outlay (i.e. mitigation, construction, etc.)
  - Do nothing -- wait for complaints

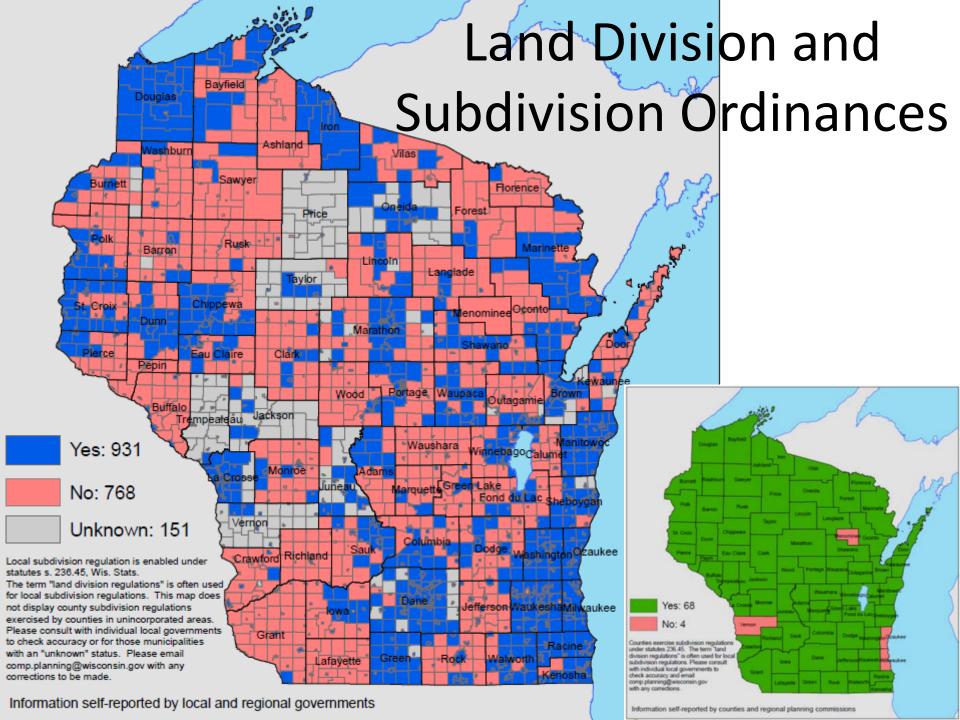
#### Zoning – Relief Mechanisms

- Variance allowed "violation" of an ordinance standard (decided by zoning board)
- 2. Appeal contested decision or interpretation of the zoning ordinance (decided by zoning board or circuit court)
- Map or Text Amendment (Rezoning) change to the zoning ordinance (adopted by governing body with advisory recommendation from plan commission)

## Zoning – Amendments

#### Legislative decision – reasonable and constitutional

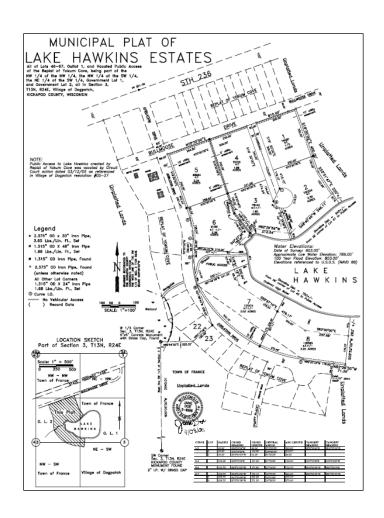
- Suggested rezoning criteria:
  - Consistent with comprehensive plan.
  - Meets criteria for proposed district. May include soil suitability, septic suitability, environmental suitability, proximity to wetlands and adjacent waters, etc.
  - Compatible with adjacent uses. Avoid potential conflicts with neighbors such as noise, litter, lighting, aesthetics, construction erosion, and stormwater runoff.
  - Public purpose. Should provide public purpose or benefit, not merely benefit an individual property owner.



## Is a subdivision plat required?

## Scenario 1 Jack and Jill propose creating 5 lots that are each 1.5 acres in size. 160 acre parcel & JILL JOHNSON N5238

## Is a subdivision plat required?



#### YES!

- State provides minimum standards for subdivisions
  - Creation of 5 or more parcels of 1½
     acre or less within 5 years
  - plat map, monuments, legal description, sanitation, street access
- Counties, towns, cities, villages may also have ordinances
- Most restrictive ordinance applies

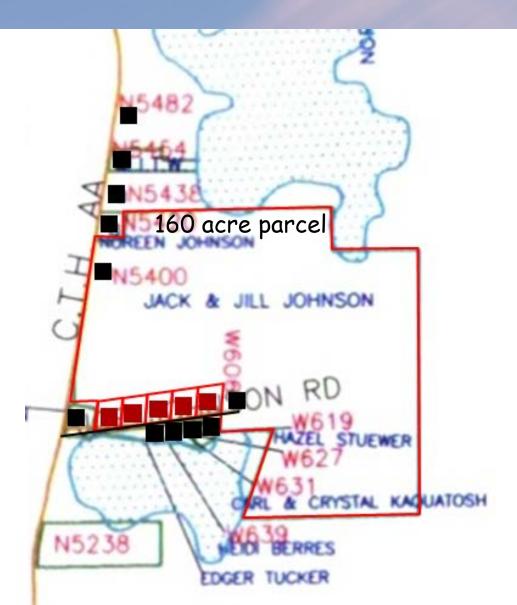
## Who has plat review authority?

#### Scenario 1

The subdivision is located in a town approximately 1 mile from the nearest village.

The county has a subdivision ordinance.

The town and village do not.



## **Objecting Authorities**

- The following agencies have authority to "object" to state-defined subdivision plats:
  - <u>Dept. of Administration</u> all subdivisions reviewed for compliance with surveying, layout, mapping and plat submittal requirements.
  - Dept. of Transportation subdivisions that abut a state trunk or connecting highway reviewed for public safety issues and the preservation of public interests/investments.
  - County planning agency subdivisions not served by public sewer reviewed for lot size/elevation necessary for proper sanitary conditions.
  - Some counties (i.e. Brown) review for conflicts with parks, highways, airports, schools, and other planned public developments.

#### **Approving Authorities**

- The following units of government have authority to "approve" of state-defined subdivision plats:
  - <u>City</u> if the subdivision is located in the city or its extraterritorial plat review jurisdiction
  - Village if the subdivision is located in the village or its extraterritorial plat review jurisdiction
  - Town if the subdivision is located in the town or an area whose annexation is being contested by the town
  - County if the subdivision is located in the county and outside the city or village plat review jurisdiction

#### Extraterritorial Plat Review

- The extraterritorial plat approval jurisdiction extends:
  - 3 miles from a first, second, or third class city
  - 1.5 miles from a fourth class city or village
- The city or village must have an adopted subdivision ordinance or official map to exercise this authority

Answer: State, County and Town review Scenario 1

## Is a subdivision plat required?

# Scenario 2 Jack and Jill propose creating 25 lots ranging in size from 5-10 acres. N5238

## Is a subdivision plat required?

#### It depends on local regulations...

	No. parcels	Parcel size	Time period	
State	5 or more	1.5 acres or less	5 years	No
Racine Co.	5 or more	3 acres or less	5 years	No
Kenosha Co.	5 or more	5 acres or less	5 years	Maybe
Walworth Co.	5 or more	15 acres or less	5 years	Yes

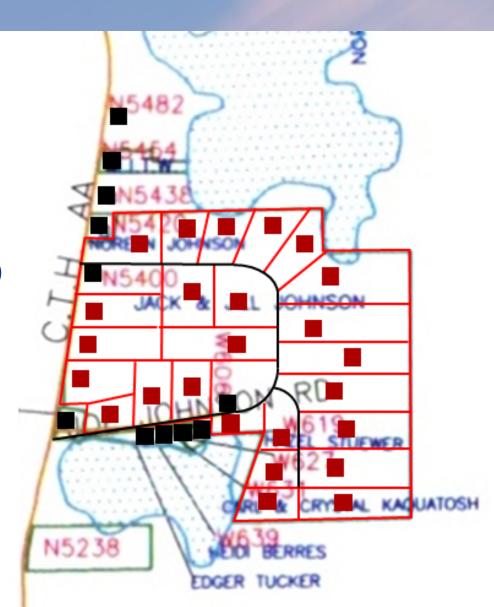
#### How does your community define "subdivision"?

Brown County  $\leq$ 40 acres in sewer service area;  $\leq$  10 acres elsewhere Several counties regulate 5 or more parcels of any size

#### What can the town review for?

#### Scenario 2

- Layout, access and safety (sight lines, turning radius, emergency vehicle access, etc.)
- Provision of public improvements (street lights, curb and gutter, etc.)
- Efficient use of public facilities/services (road length, proximity to existing utilities, etc.)
- Preservation of natural features (steep slopes, shorelands, wetlands, forests, etc.)
- Compatibility with adjacent uses (use, intensity, scale, etc.)

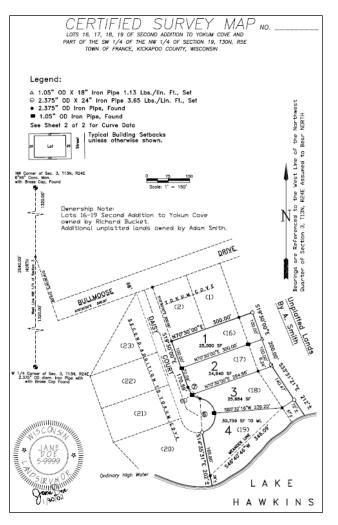


#### What can the town review for?

- Plat approval may <u>only</u> be conditioned on:
  - Compliance with local ordinances in place at time of submittal
  - Consistency with comprehensive plan or official map
  - Provision of public improvements or financial guarantees (contained in a town/village/city subdivision ordinance)
  - Satisfaction of objections raised by state agencies
  - Other requirements of Wis. Stat. Ch. 236

Short answer... items contained in an <u>adopted</u> comprehensive plan, ordinance or official map.

#### Land Divisions Not Subject to Plat Review



- Land divisions that do not meet state or local definitions of a subdivision (usually 4 or less parcels) may be surveyed, monumented and mapped by a registered land surveyor.
- The approved certified survey map is filed with the county register of deeds.

- Subdivision plats must be referred to the plan commission for review and a recommendation.
- The governing body may delegate preliminary or final plat approval authority to the plan commission.
- Final plats dedicating streets, highways or other lands must be approved by the governing body.

(Wis. Stat. 62.23(5) and 236.10(3))

#### Typical Plat Review Process

- 1. Pre-Application Conference (PC and Staff *if required*)
  - Informal review intended to spot problems upfront
- 2. Preliminary Plat Approval (GB or PC if required or submitted)
  - Submission of detailed plans and maps
  - 90 days for local government to approve, condition or deny
- 3. Final Plat Approval (GB or PC)
  - Submission of detailed engineering and design drawings that meet requirements of Ch. 236
  - 20 days for state agencies to register objection
  - 60 days for local government to approve, condition or deny
- 4. Survey by registered land surveyor and recording with county register of deeds

#### PRE-APPLICATION

#### **Department of Community Development**

3805 S. Casper Drive P.O. Box 510921 New Berlin, Wisconsin 53151-0921

> Ph: (262) 797 2445 Fax: (262) 780 4612

www.newberlin.org/dcd



- Dumpster Enclosures
- Cross sections of all RTU, wall mounted meters or air handling units.
- Lighting Plan Parking Lot and Street Lighting if required

#### §226 & §275-55 Stormwater & Drainage Plan

- Stormwater Management Plan meeting the requirements of Chapter 226
- Master Grading Plan drawn to a scale no greater than 1"=100' on no smaller than 24" x 36" sheets
- Erosion Control Plan drawn to a scale no greater than 1"=100' on no smaller than 24" x 36" sheets

**CHECK LIST** 

#### §275-24C(3) Utility Plans

- The Utility Plan may be incorporated into the site plan as long as it remains readable.
- Utility Plans draw to a scale no greater than 1" = 100' on no smaller than 24" x 36" sheets (four copies required).
- Sewage Disposal with location of pipe, septic field, holding tank or sampling manhole
- Water Supply source with location of pipe or well
- Location of electric, gas and telecommunication equipment
- Location of existing and proposed utility easements
- RTU, wall mounted meters or air handling units.

#### **§275-56 Landscaping Plan**

- Landscaping Plan to a scale no greater than 1" = 100' on no smaller than 24" x 36" sheets (four copies required)
- Landscaping Plan drawn and colored suited for public presentation to fit on a single 11" x 17" sheet (eighteen color copies
- Signature of Landscape Architect that prepared plan
- Fiscal security installation and maintenance bond or letter of credit
- Limits of Disturbance boundary, §275-54A
- Size, location, type and height of new and existing landscaping
- Screening materials
- Location of electric, gas and telecommunication equipment screening
- RTU, wall mounted meters or air handling units screening.
- Buffer yard landscaping
- Existing wooded areas
- Watercourses

REV: 2/13/2006

- Scenic or significant vistas
- Pedestrian Access / Sidepaths / Trails

#### **§275-54 Natural Resource Preservation**

Limits of Disturbance (LOD) boundary shown on Site Plan and Landscaping Plan

- No development, grading or vegetation removal or alteration (other than approved landscaping) shall occur outside the LOD
- Residential uses: No more than 60% of the total gross area to be within the LOD
- Non-Residential uses: No more than 75% of the total gross area to be within the LOD
- Woodland, tree and vegetation protection shown on Landscaping Plan
- Location and size of all significant trees (deciduous trees with a DBH of 5 inches or larger or conifers trees 10 foot and taller)
- Significant trees to be removed shall be identified
- Location and size of all replacement trees, see §275-54B(6)

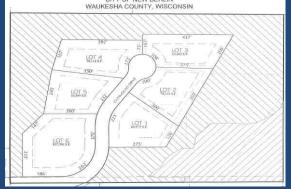
Wildlife conservation plan (only if required by staff) in accordance with §275-54C

#### §275-37B(4)(b) Wetland Field Verification



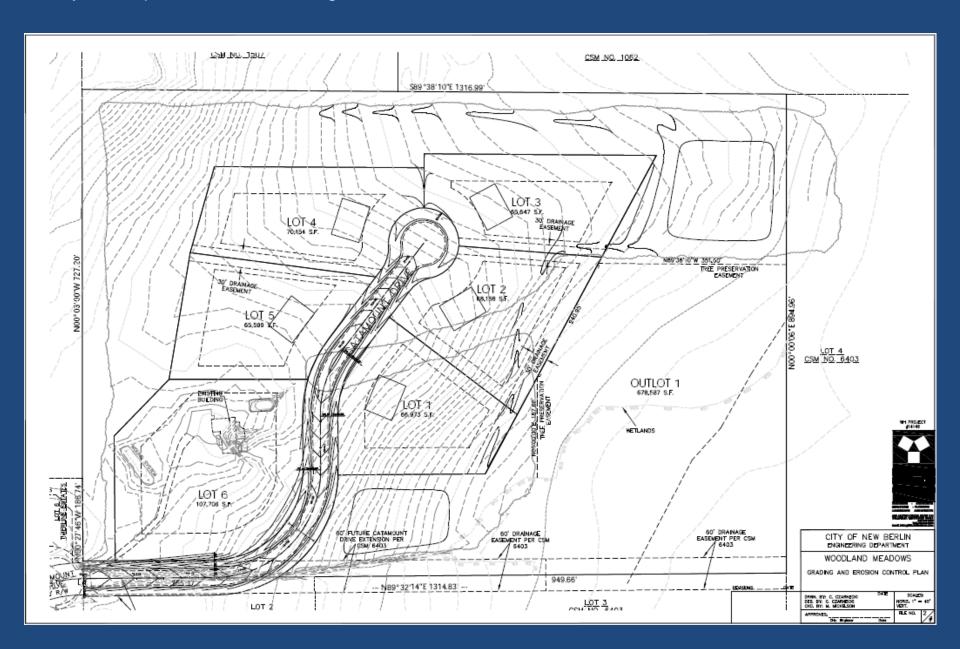


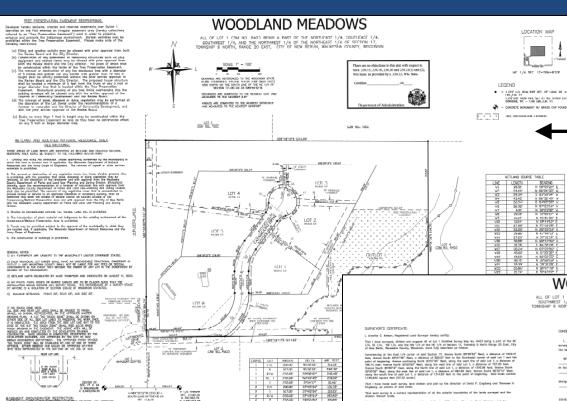
#### WOODLAND MEADOWS





**Preliminary Plat** drawn to scale including location of streets, utility lines, parks, storm drainage, sewer and water lines, etc....





Final Plat including subdivision name, legal description, street names, boundaries, measurements and other engineering data.

Must follow accepted printing, layout and binding standards.

#### WOODLAND MEADOWS

ALL OF LOT 1 CSM NO. 6403 BEING A PART OF THE NORTHEAST 1/4, SOUTHEAST 1/4, SOUTHEAST 1/4, AND THE NORTHEAST 1/4 OF THE NORTHEAST 1/4 OF SECTION 17, TOWNSHIP A NORTH BANGE 20 EAST, CITY OF NOW BERLIN, WALKESHA COUNTY, WISCONSIN

CONSENT	OF MONTGAGES:
	martigages of the above described lend, de hereby remeant to the
	dividing, magazing and dedication of the land described on this plat, and I do hereby cansent to
	cartificate of Dould P. Engstong and Thorsana K. Engstony, sensor.
	de la comita del la comita de la comita de la comita del la comita de la comita del la comit
WINESE	S the hand until seed of mortgoges, this day of
M the pres	
	(See)
Mortsopee	
TIME OF	wscorder)
	COUNTY) SE)
Personally	some before no this day of 20 the shore named
	to no known to be the person who executed the foregoing instrument and admirelety.
the some.	
(Notory Se	0)
	Notice Public
	facery Patric, Patricin
My commit	uios suires
-,	
constitution of	ANNINT PROVIDES
011011110	THE REAL PROPERTY OF THE PERTY
An acres	twic for electric and communications service is nevery granted by
	nd Thoracea K. Engaleny , Grantor, to
0440 1: 0	in the same of the
wannes	N ELECTRIC POWER COMPANY, o Waconsin corporation doing business as Ne Energies
Growtee.	
Gr Con 1000.	

that require processor and region to constant, bands, quests, region, require have less to the followed and consecutive with revenue of advantaged to transition and definition of advantaged to transition and definition of advantaged to the control of the contro

The great of essement sholl be binding upon and leave to the benefit of the beins, successed and assigns of all portion herets.



COMMON COUNCIL APPROVAL CERTIFICATE:	
Resolved that the Plut of WOODLAND MEADONS, in by the Common Council on this day of	the City of New Berlin, exercy, in hereby approved 29
Jesh F. Chiovallera, Nayor	Bota
I bandly cardly that the foregoing in true and normal $\ensuremath{\mathbb{C}}$ by of New Berlin.	very of a resolution adapted by the Common Council of the
Marilyn Gouger, City Clerk	Date
CITY OF NEW BOILER PLANNING COMMISSION APPROVAL	
Resolved, that the above Pict of MODDLAND MC/ Commission on this dop of	CORE is hereby opproved by the Dity of New Berlin Planning
Onderson	_
CERTIFICATE OF GITY TREASURES. STATE OF WILLDOOMS	
WALKESHA COUNTY) 55	
<ol> <li>Michael Holchgan, heing the sky appainted, qualified the hereby swittly that is accordance with the records special communities or of WOCCU. MICH. MICH. 1995.</li> </ol>	in my office, there are no aspeld teses or unpold
Boted	Michael Holzinger, Dity Treasurer
CERTIFICATE OF COUNTY TREASURER:	
STATE OF INSCONSIN)	

#### Accompanied by:

Surveyor's certificate of compliance, Owner's certificate of dedication, Consent of mortgagee, Certificate of taxes paid, Description of easements, and Local government approvals.

#### Required Referrals:

- Land division and subdivision plats (Wis Stat 62.23(5))
- Adoption or amendment of subdivision or land division ordinance (Wis. Stat. 236.45(4))
- Amendment or repeal of comprehensive plan, zoning ordinance, official map (Wis Stat 62.23(5))

In most cases, Plan Commission has 30-day review period before decision-making body may take action.

Failure to refer may result in a court voiding the action.

#### Required Referrals:

- Location and design of public buildings (Wis Stat 62.23(5))
- Location of statues and memorials (Wis Stat 62.23(5))
- Acquisition of or changes to land for public purposes (street, park, airport, housing, etc.) (Wis Stat 62.23(5))
- Location, extension or abandonment of public or privately-owned utilities (Wis Stat 62.23(5))
- Application for licensure of a child welfare agency or group home (Wis. Stat. 48.68(3)) or community-based residential facility (Wis. Stat. 50.03(4))
- Creation of a pedestrian mall (Wis. Stat. 66.0905)
- Proposed housing projects (Wis. Stat. 66.1211(3))

#### Other programs that require PC involvement:

- Tax increment financing district (Wis. Stat. 66.1105)
- Business improvement district (Wis. Stat. 66.1109)
- Architectural conservancy district (Wis. Stat. 66.1107)
- Reinvestment neighborhoods (Wis. Stat. 66.1107)
- Urban redevelopment and renewal projects (Wis. Stats. 66.1301 and 66.1331)

#### Additional matters at discretion of governing body

 ex. conditional use permits, site plan review, planned unit developments, intergovernmental agreements, etc.

#### **Presentation Outline**

#### Plan commission roles and responsibilities

- ✓ Planning and plan implementation
- ✓ Development review conditional use, rezone, plat review
- ✓ Referrals and advisory recommendations

#### Procedural responsibilities

- ✓ Open meetings, public hearings, site visits
- Impartial decision makers and recusal
- ✓ Making and recording decisions

## Open Meetings

#### Wisconsin's Open Meetings Law requires:

- meetings are open and accessible to the public, including the disabled.
- the public is provided with advanced notice of meetings.
- closed sessions are limited to specified circumstances and procedures.

## Open Meetings



<u>Purpose test</u> = discussion, information gathering or decision-making on a matter within the jurisdiction of the body.



<u>Numbers test</u> = enough members of a body are present to determine the outcome of an action.

- If one-half of the members of a body are present,
   there is a meeting unless the purpose test is not met.
- A lesser number of members may meet the numbers test if they can block a decision.

## Open Meetings

 Phone conferences, letters, e-mails or faxes between board members may constitute a meeting if the numbers & purpose tests are met.

 A series of phone calls or conversations to "line up votes" or conduct other business violates the law.

Discussion of meeting scheduling & logistics is OK.

#### Closed Sessions

#### Closed sessions are limited by statute:

- Deliberations concerning a judicial or quasi-judicial "case" with opposing parties
- Legal consultation for current/likely litigation
- Deliberations regarding property acquisition and other bargaining issues
- Personnel matters including employee performance, compensation, discipline, etc.
- Damaging personal information
- Others listed at Wisc. Stat. §19.85



#### Conduct of Closed Sessions

- Record individual votes to convene in closed session.
- Those who vote against may participate without liability.
- Attendance limited to body and parent body.
- Legal counsel and others essential to closed session may also attend.
- Consider only matters for which session is closed.
- Motions and decisions must be recorded.

## **Notice Requirements**

- Public Meeting Notice
  - At least 24 hours prior (2 hours for good cause)
  - May be posted (3 locations recommended)
  - Paid, published notices not required
- Public Hearing Notice
  - 1 newspaper publication at least 30 days prior to comprehensive plan adoption or amendment
  - 2 consecutive newspaper publications in 2 weeks prior to ordinance adoption or amendment
  - Other decisions as specified by ordinance



## Site Inspections

#### What are your options??



## Site Inspections

 Should decision-makers view the site as individuals? As a group?

Either. Must have inspection authorization, which may be included on application. Group visits must be noticed as an open meeting.

Can the public go on-site?

If the board/commission goes on-site as a group, the inspection is an open meeting and must include the public. Otherwise members of the public must obtain owner's permission.

## Site Inspections

 Can decision-makers question the property owner on-site? How about staff?

You can ask technical questions or clarifications. All other questioning and discussion should be saved for the hearing.

 Who can decision-makers talk with during the ride from the site to the meeting?

They can talk to anyone, just not about board/commission issues.

# Discretion

## Rules for Decision-Making

- •Constitutional and reasonable.
- •Public participation encouraged.

# Legislative policies, plans ordinances,

amendments

- Pre-determined standards apply.
- Conditions may be applied.
- Procedural due process.
   (notice, public hearing, record, impartial decision-maker)

#### Quasi-judicial

variances conditional uses plat review

- •Apply ordinance as written.
- No additional conditions.

Administrative permits

## Impartial Decision-Makers

Statutory Conflicts of Interest (Wis. Stat. s 19.59 and s. 946.13)

- A local official cannot use a public position for the private benefit or financial gain of:
  - the individual
  - immediate family members
  - organizations they are associated with

## Impartial Decision-Makers

Bias of Local Officials (Keen v. Dane County, 2004 WI App 26)

- Payne & Dolan applied for a conditional use permit (CUP) for a gravel pit
- CUP was granted over the protests of neighbors
- Neighbors appealed



## Impartial Decision-Makers

#### Biased??

#### Decision maker #1

Advocate
Risk of bias too high

 A letter was submitted as part of the CUP application stating: "Payne and Dolan has always stood out above the rest in their efforts and success in being a good corporate citizen and caretaker of the land."

#### Decision maker #2

Prior, independent business transaction

 Had leased his land to Payne and Dolan for the operation of a gravel pit.

# Impartial Decision-Makers

 Local officials deciding on quasi-judicial matters (i.e. conditional use, variance, etc.) must not harbor <u>bias</u>, or an impermissibly high risk of bias, or <u>prejudge</u> the application

Keen v. Dane County, 2004 WI App 26

### Impartial Decision-Makers

- "Recuse" yourself from decisions that present a conflict of interest or bias (or appearance of bias)
  - Not the same as abstaining (not voting)
  - Do not participate in decision <u>or</u> discussion leading up to decision
  - Physically separate yourself from the decisionmaking body
  - If you need to provide testimony, do so as a member of the audience

# Impartial Decision-Makers

Ex-parte Communication = discussion regarding a pending matter not included in the public record.

- Quasi-judicial decision-makers should...
  - avoid it,
  - disclose it, and
  - encourage citizens to make important information part of the public record.

- Back to the gravel pit case in Dane County...
- Local ordinance listed 10 factors to consider when deciding a CUP
  - Purposes of zoning district
  - Availability of alternative locations
  - Compatibility with existing or permitted use on adjacent lands...



- After a very lengthy discussion...the CUP was granted with 61 conditions
- But the decision did not refer to the 10 factors in the ordinance

 A record without any reference to the factors in the ordinance is not sufficient

- Lamar applied for a variance to raise a billboard above the City's max sign height
- BOA denied variance stating that the variance criteria were not met



Lamar Central Outdoor v. Board of Zoning Appeals of the City of Milwaukee, 2005 Wisconsin Supreme Court

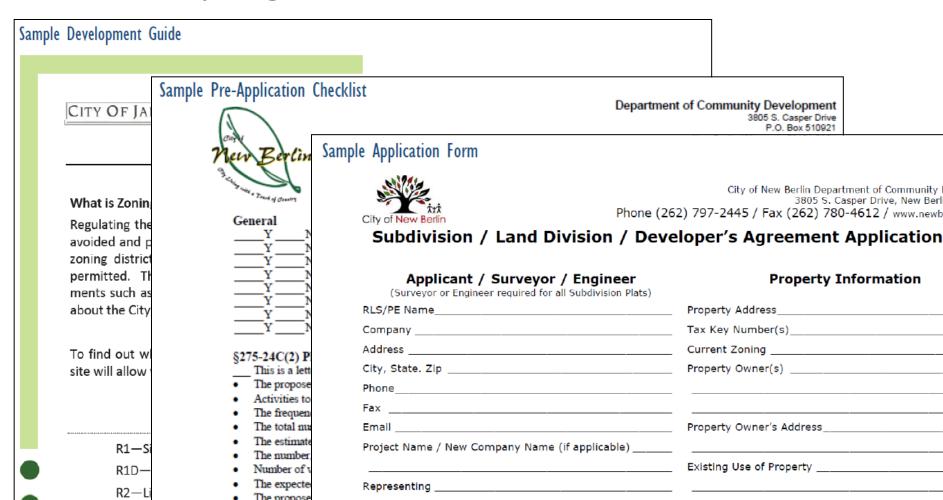
- Decision-makers must express, on the record:
  - 1. the statutory or ordinance <u>criteria</u> under which the application is decided and
  - 2. the <u>reasons</u> the criteria are or are not satisfied
- The reasons do not need to appear in a written decision but should appear somewhere in the public record (meeting minutes, transcript, recording, etc.)
- If appealed, a judge will review the record and needs to be able to follow your reasoning

- Which motion would you prefer?
  - I move we recommend denial.
  - I move we recommend denial because the petitioner did not meet the standards.
  - I move we recommend denial because this guy isn't from here and we don't know him.
  - 4. I move we recommend denial because the petitioner failed to show increased traffic will not create a pedestrian hazard.

#### Application forms should prompt:

- Contact information
- Property description
- Current conditions
- Maps, photos, scale drawings
- Compliance with ordinance standards

Sample guides, checklists and forms



#### Decision forms should prompt:

- Facts of the case
- Compliance with ordinance standards
- Recommendation or decision
- Related conditions or limitations

Sample decision forms

W.	Application/Petition #
	Plan Commission Decision Form
I. Findings of Fac	t
Name, address ar	nd phone number of applicant:
The applicant requ	
	/ / final plat approval I use / special exception
Zoning ma	p / text amendment
☐ Comprehe	nsive plan map / text amendment
	of property and surrounding conditions:

# Legally Defensible Decisions

Courts defer to local decision makers when these tests are met:


- 1) Subject matter jurisdiction
  - Did the body decide a matter that it is empowered by statute or ordinance to act on?
- 2) <u>Proper procedures</u>
  - Did the body follow proper procedures (open meeting law, public notice, hearing, record of decision, etc.)?
- 3) <u>Proper standards</u>
  - Did the body apply proper standards in making the decision? (refer to standards for rezonings, CUPs, plat review)
- 4) Rational basis for the decision
  - Could a reasonable person have reached this conclusion?
- 5) <u>Evidence in the record</u>
  Do facts in the record of the proceedings support the decision?

#### Plan Commission Handbook (CLUE, 2012)

www.uwsp.edu/cnr-ap/clue/Pages/publications-resources/PlanCommissions.aspx

- I. Introduction to the Plan Commission
- II. Procedural Responsibilities
- III. Community Planning
- IV. Public Participation
- V. Plan Implementation
- V. Ordinance Administration
- VI. Zoning Regulations
- VII. Subdivision Regulations

Plus forms, worksheets, glossaries and recommended resources




#### Land Use Tracker Newsletter

- ✓ Published quarterly by the Center for Land Use Education
- ✓ Distributed via email or accessible on the web: www.uwsp.edu/cnr-ap/clue/Pages/LandUseTracker.aspx

#### Includes:

Wide range of articles and legal updates focused on planning and land use regulation Calendar of events (including workshops)
Appropriate for local officials, planning and zoning staff, and interested citizens



# Thank You!

Rebecca Roberts rroberts@uwsp.edu www.uwsp.edu/cnr-ap/clue 715-346-4322





