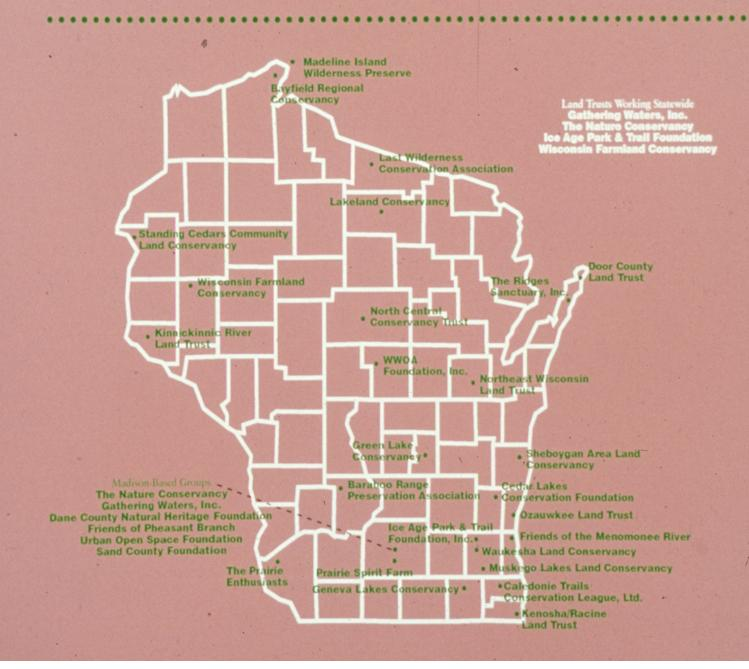








#### WISCONSIN LAND TRUSTS










# CONSERVATION EASEMENT WHAT IS IT?

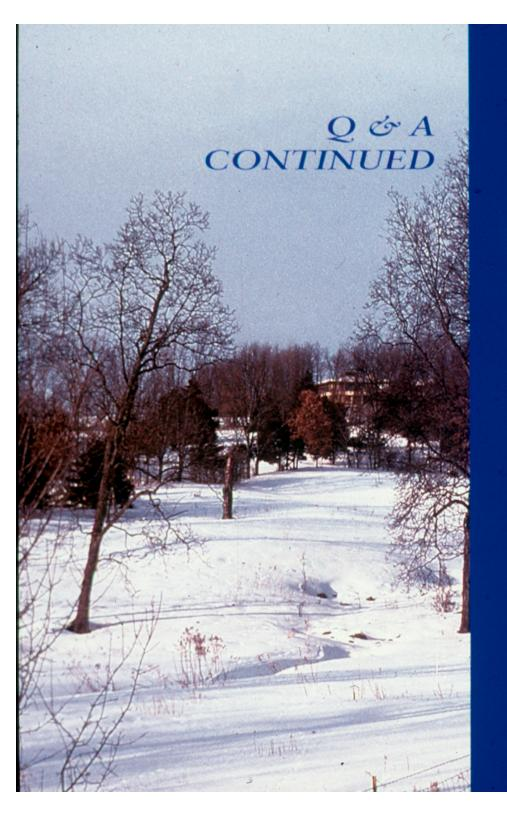
A conservation easement is a voluntary legal agreement between a landowner and a land trust or government agency that:

- Restricts present and future uses of the land
- Protects a parcel of land forever
- Is flexible and can be tailored to the needs of the landowner or the property
- Allows the land to remain in private ownership so the landowner can live on, donate, sell or bequeath the property
- Can entitle the landowner to several types of tax deductions if the easement is donated

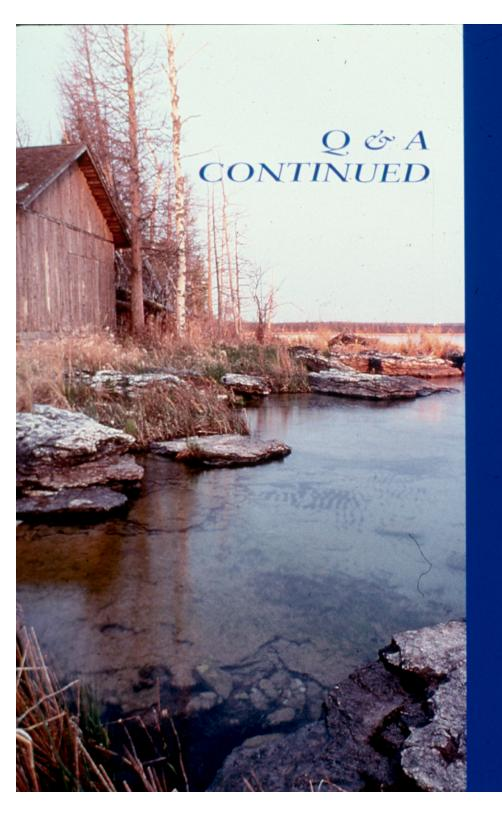
# CONSERVATION EASEMENT Q & A



- Who holds a conservation easement and how is it administered?
- A A qualified nonprofit organization, like a land trust or government entity, can hold an easement. The organization is responsible for establishing, monitoring and enforcing the easement in perpetuity.
  - Who decides what restrictions govern a conservation easement?
- A The landowner and land trust or other entity decide together.



- O Does a conservation easement grant public access to land?
- A No. But access can be a stipulation of an easement agreement.
- O How does an easement effect the landowner's ability to sell, develop or pass the land to heirs?
- A Restrictions defined in the easement document run with the land forever so protected land can be sold or transferred at any time without affecting enforcement.

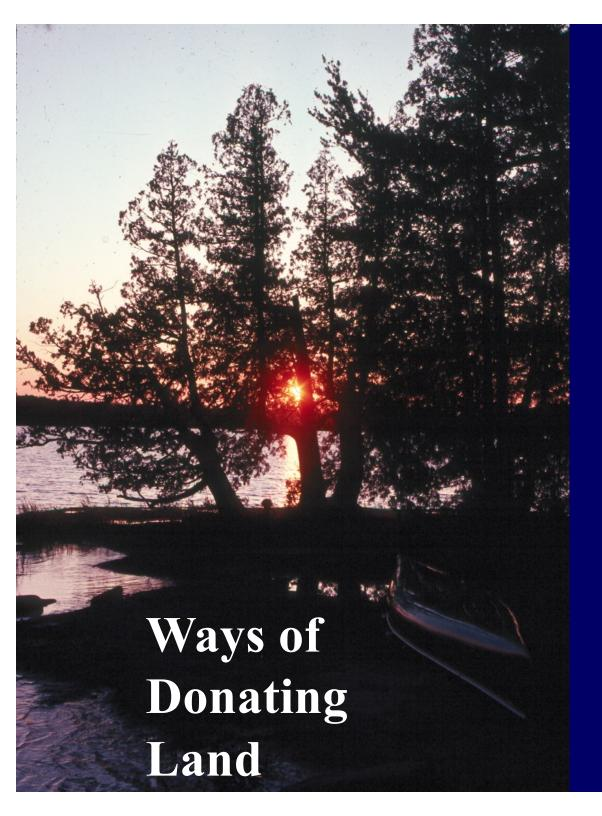


- What are the financial benefits of donating a conservation easement?
- A Landowners who donate an easement to a land trust or other qualified entity can claim a charitable deduction. This can include federal and state income taxes, federal estate taxes, gift taxes and property taxes.
- O How is the value of a conservation easement determined?
- A The difference between the property's fullmarket value before and after donation of the easement.



# COMMON REASONS A LANDOWNER DONATES LAND TO A LAND TRUST

- Their love for the land
- Support for the land trust's mission
- There's no heir or likely heirs cannot or will not protect the land
- Property is highly appreciated
- A desire to reduce estate tax burdens
- Treasured land is too great a responsibility



Outright donation


Donation by bequest in will

Remainder interest or reserved life estate

Trade lands

Lease back











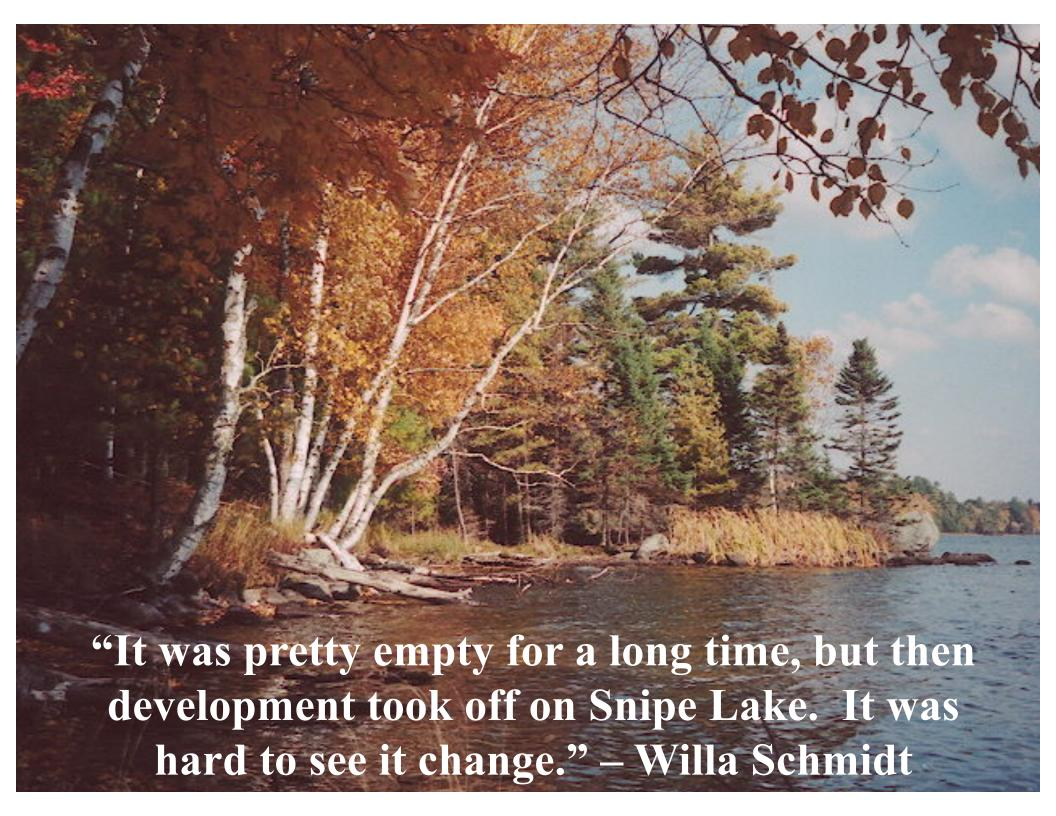




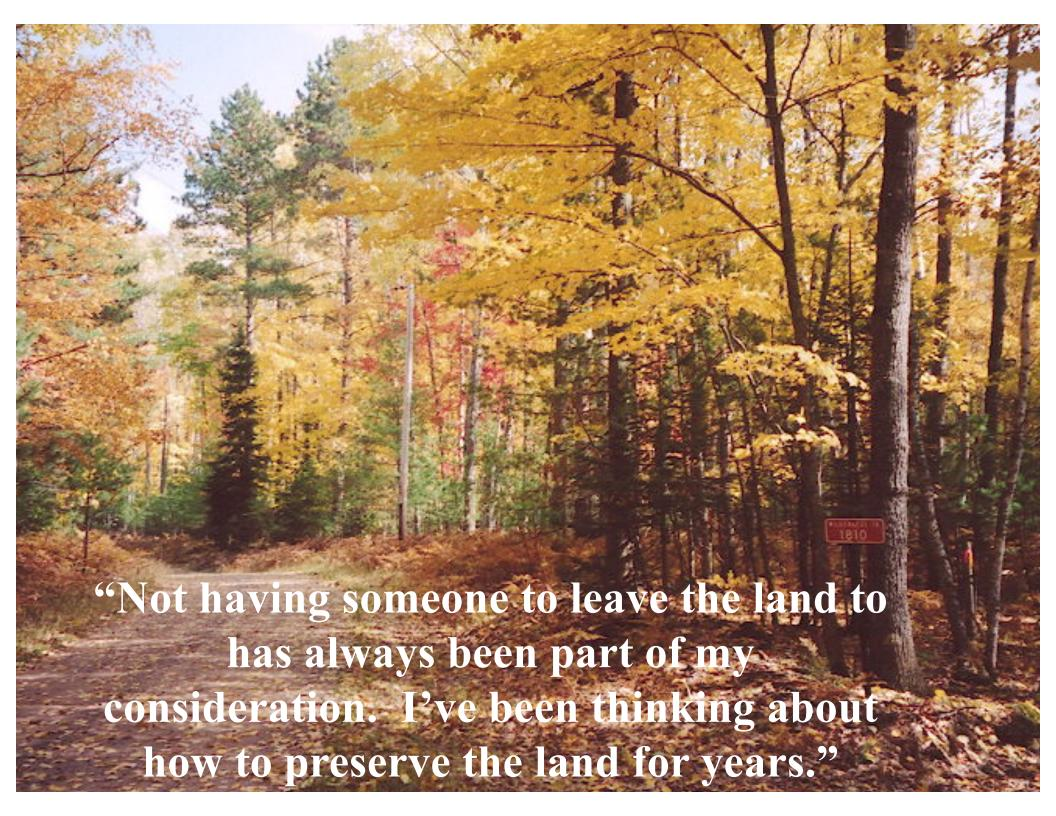















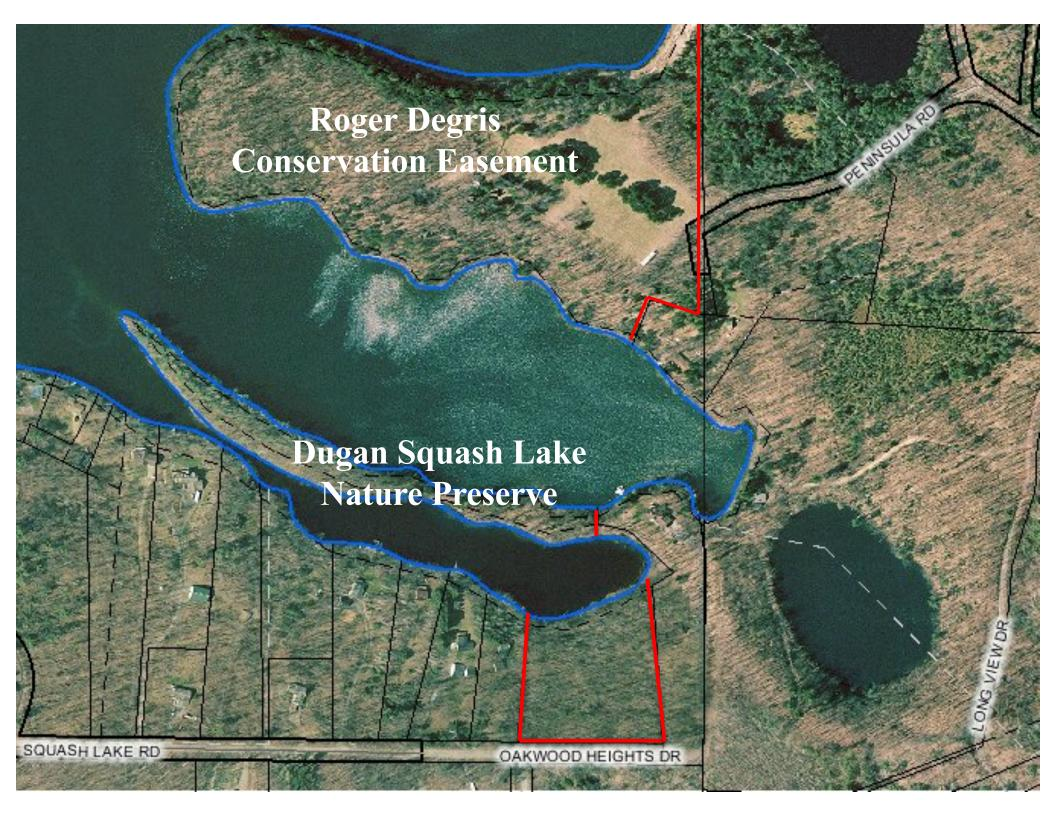


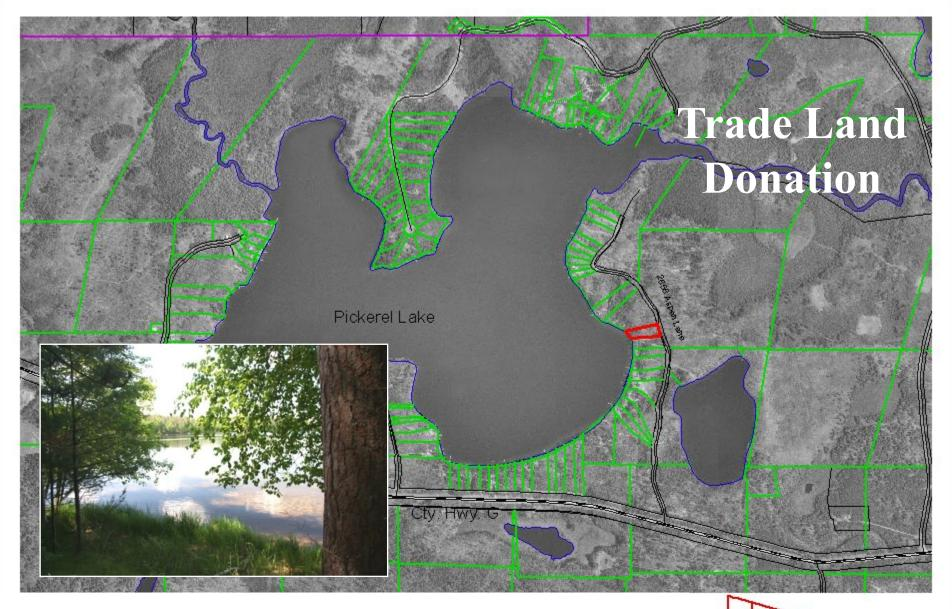


#### **NWLT Conservation Interests**

- Large remaining shorelines on otherwise developed lakes
- Wild Lakes
- Upper Wisconsin River/Northern Rivers Initiative
- Blocks of forest lands
- Contiguous/in-fill with public lands







#### **FOR SALE to support NWLT!**

100-foot lot on Pickerel Lake near Eagle River, Vilas County.







#### **Outreach Projects**

- Landowner education projects in Price County focusing on large sections of natural lake shorelands & all "wild lakes".
- Priority river & stream property owners in Forest County.









#### Northwoods Land Trust

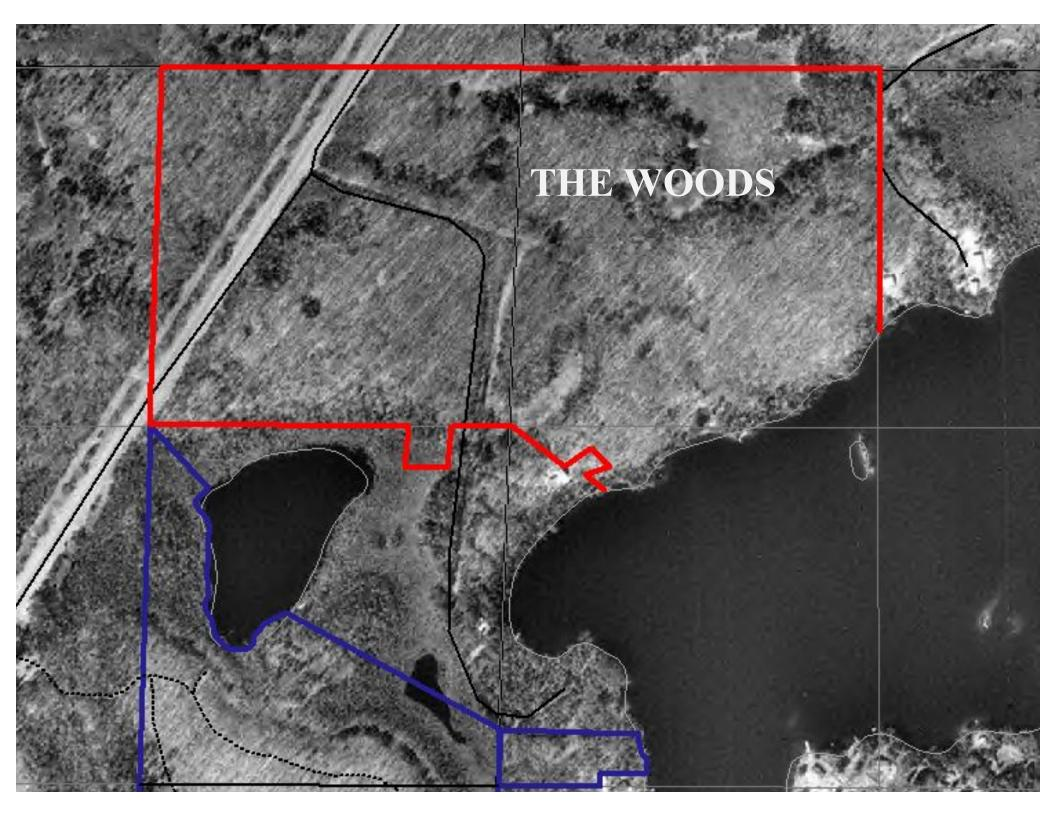
**Contact: Bryan Pierce Executive Director** P.O. Box 321 Eagle River, WI 54521-0321 (715) 479-2490 nwlt@northwoodslandtrust.org www.northwoodslandtrust.org

SCENARIO 1: THE WOODS
 100-acres w/ 1000 feet of frontage.

Old structures do not meet minimum setback, but want to add on and build a new bunkhouse.

Two college-age sons to inherit the property.

Concerned with property taxes, estate taxes and sons' ability to manage the property.



• SCENARIO 2: THE FLOWAGE 75 year old widower with no heirs Peninsula on river flowage Not interested in dealing with DNR Wants to live on land until he dies Has little income, so may need compensation for conservation

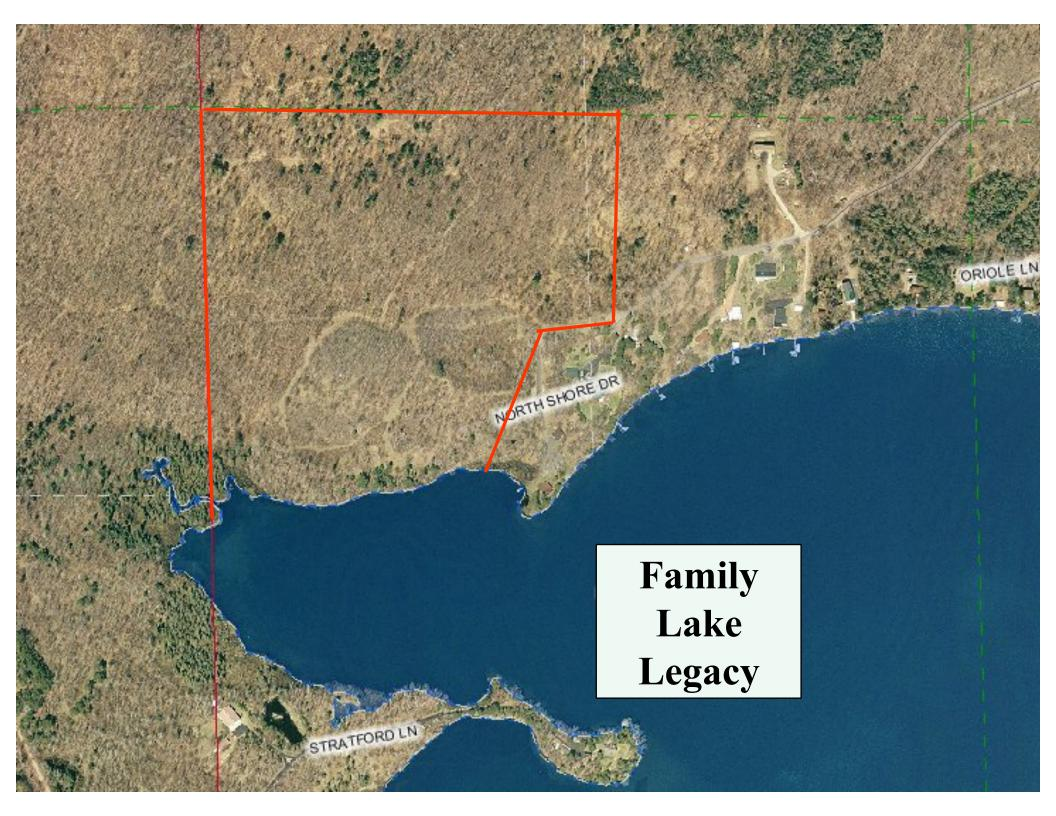


• SCENARIO 3: FAMILY LAKE LEGACY Elderly woman with several children – she fears they will sell for development.

Long stretch of critical shoreline.

Going into nursing home and must sell the property.

Lake Association would like to see it protected.



• SCENARIO 4: YOU or YOUR LAKE! What conservation tools might work best?