
#### Lakeshore Habitat Restoration in the Northern Highlands Ecological Landscape

WAL Conference April 6,2017

Mike Meyer, NOVA Ecological Services, Arbor Vitae, WI Dan Haskell, Chris Webster, Alex Bales, David Flaspoher Michigan Technological University, Houghton, MI. Patrick Goggin, Wisconsin Lakes Partnership, Stevens Point, WI. Carolyn Scholl & Quita Sheehan, Vilas Co. Land and Water, Eagle River, WI

for an later of the state of





## **SILENCE OF THE LOONS**

Summer is here and the car is loaded: awimsuit, sun-block, junk fiction, fishing tackle. Forget the map-you already know where you're going: All Points North. To ask why seems needless. Tell a friend you're headed North and they'll understand. We all seek refige, solice, recreation. To feel the sun after a re-freshing dip in any one of 12,400 lakes. To wonder at flowers and eagles and not a few fish. Many of us are flowers and eagles and not a few fish. Many of us are reenacting treasured recollections of youthful summers, pungent memories that linger like the sweet aroma of pine. We stek a primal tonic to offset our urbatic ex-istence, a calling loon at sunset to remind us what while is and what wild does and why wild is good. This is not merely a read tripp it is a pilotimege-Problem is, it's also a mass migration. Some Fix-low at seam like service memory how sets bolt.

it seems like every carrie the upper Midwest is bolt to some secret North Woods Shangri-In. If you

haven't noticed the bumper-to-bumper traffic, the "FOR SALE" signs and the boomtown persona perme-ating the North, you really need a vacation. For the last three years, virtually every northern county has wa its tax base soar annu pace car for states nowth A bi tourist dollars great

BRATS-BEF AHEAD NOC

Da

our Seasons Realty specializes in buildable waterfront m, a seller's original. Theis autoelievable right now. Trifoni flactor five years, the price has just styrrocker...!

AUL BUNYAN AND HIS MIGHTY AXMEN MERELY RAVAGED THE NORTH WOODS. WILL RECREATIONAL SPRAWL KILL IT? BY ERIK NESS

PHOTOGRAPHED BY RICHARD BEAUCHAMP

Evel New writes frequently about any management in we per Min


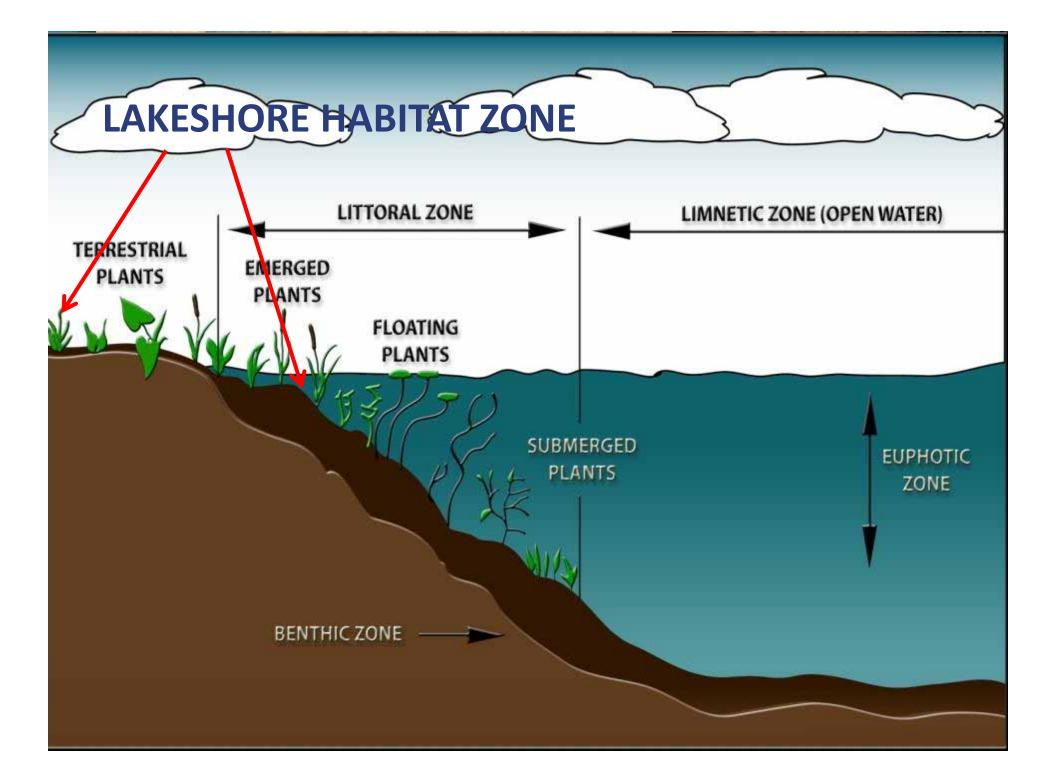


Photo by: D. Haskell



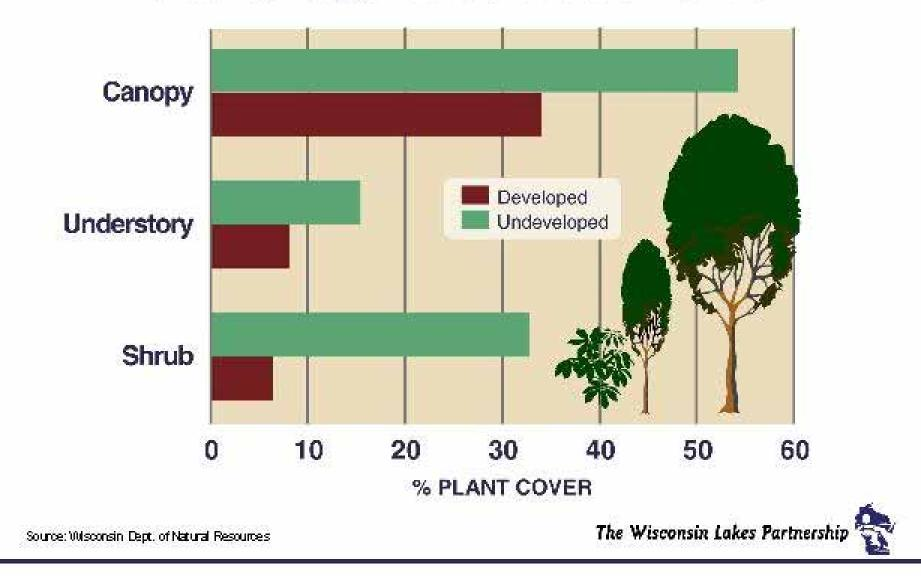


Research Findings (1990s) Current Wisconsin Shoreland Management Rules (NR 115) do not protect critical fish and wildlife habitat –

Shoreline development densities (52 homes/mile) are too high!

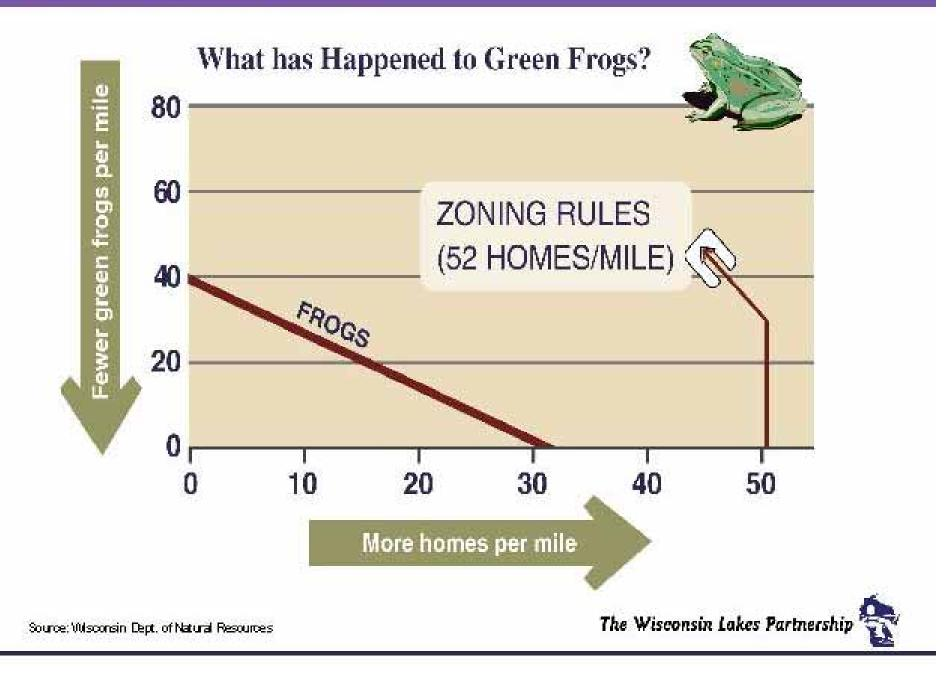
From: Elias, JE and Meyer, MW (2003) Wetlands 23: 800-816.

#### What has Happened to Shoreland Plants?



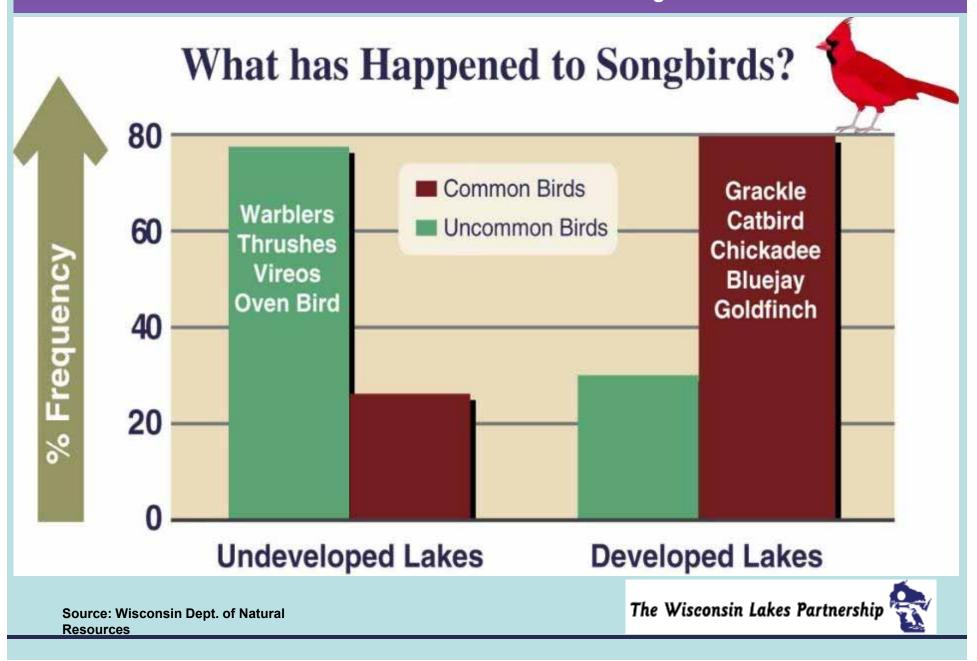
#### Shoreland green frog trends

From: Woodford, JE and Meyer, MW (2002) Biological Conservation. 110(2):277-284.



#### **Shoreland bird trends**

From: Lindsay, AR et al. (2002) Biological Conservation 107: 1-11.



#### Furbearer Abundance and Diversity Lower on Developed Lakes

9/22/08 7:24 MI HI

10/07/07 12:58 PM

9/27/08 1 27 AM NO

From: Relationship between Carnivore Distribution and Landscape Features in the Northern Highlands Ecological Landscape of Wisconsin. Haskell et al. 2012. American Midland Naturalist.

### Lakeshore Habitat Restoration uses native

trees, shrubs, and groundcover, along with natural and biodegradable materials (biologs, delta-lock bags, sediment logs, soil lifts, woody material), to mitigate development impacts by reducing lakeshore erosion and improving aquatic and wildlife habitat quality from OHWM to >10 meters inland.



Lakeshore habitat restorations (>2000 meters of shoreland) occurred on 5 developed lakes in Vilas County at which long-term wildlife and habitat monitoring was implemented.













## Measures of Success

Lakeshore Habitat Restoration will be considered a successful management practice if 10-year postplanting survey results demonstrate:

- Increased native plant abundance and diversity
- Improved wildlife habitat quality
- Increased wildlife abundance and diversity
- Reduced surface water and nutrient run-off

**Best Management Practices** - Survival and growth of restored native vegetation and erosion control effectiveness is also monitored to develop cost/effective management recommendations in the Northern Highlands





## Five Lakeshores restored and matched with reference lakeshores

#### **High-Development:**

- Found
- Moon
- Lost
- LSG
- Crystal

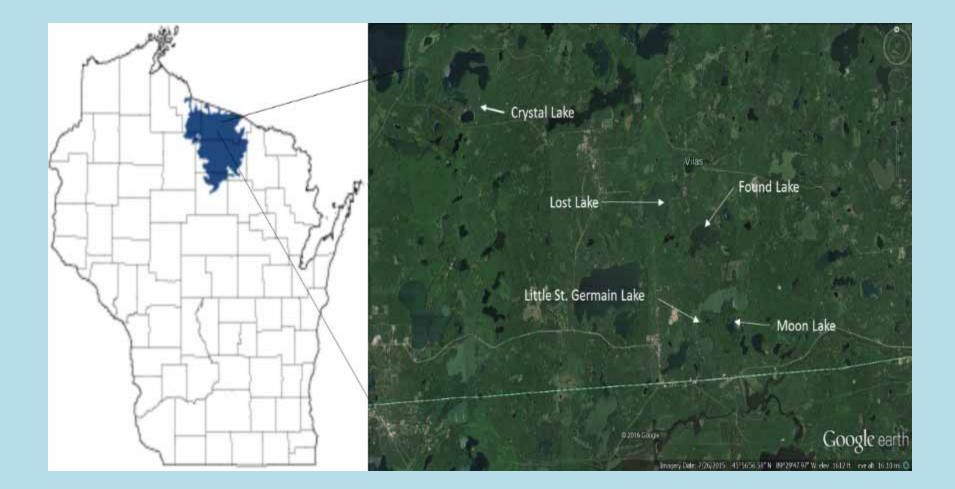
#### Low-Development:

- Escanaba
- Jag
- White Sand
- Star
- Starrett

#### Lakes were paired by:

- •Surface size
- •Water Chemistry
- •Lake Type (drainage, seepage, spring)
- •Substrate

# Targeted lakeshores for restoration within NHEL



## **Vegetation plot location using GIS**

#### Moon Lake Control & Restored

Jag Lake Reference





Maps created by B. Fevold

## **Establishing habitat plots**

- Landowners contacted for permission
- 10 x 10 m plots set up adjacent to shoreline for long term monitoring
- Plots approx. 50 m apart
- Data collected concurrently on matched sites



### **Restoration Efforts**

- 26 private properties on Found, Moon, Lost, LSG Lakes & Crystal (public)
- ≈40,000 ground cover plants (100 spp.)
- ≈8,000 shrubs (30 spp.)
- ≈800 trees (20 spp.)
- ≈15,000 m of fence (deer exclosure)
- Plant density based on WI-BioTech Note 1



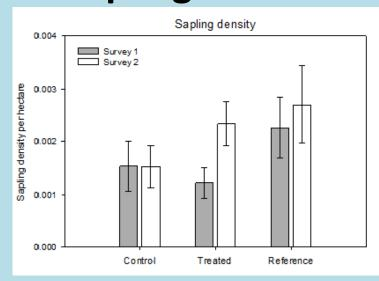
Photos by D. Haskell

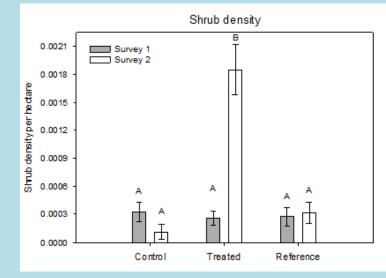
#### Methods: Habitat measurements made prior & post restoration activities

- Live saplings and shrub > 30 cm in height but having < 5 cm DBH</p>
- Visional Obstruction Density (VOD) to estimate the percent cover at four different height categories (0-0.3 m, 0.3-1 m, 1-2 m, 2-3 m)
- Woody Habitat (logs & snags)



#### Results: sapling and shrub stem density increased

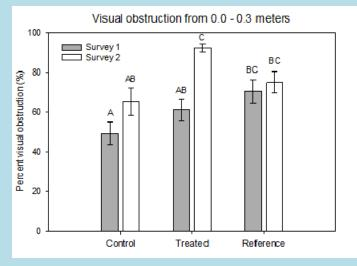


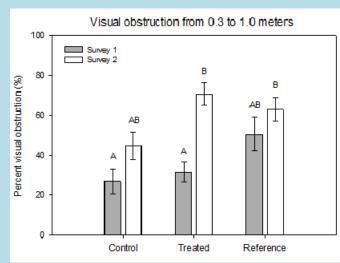




Photos: D. Haskell

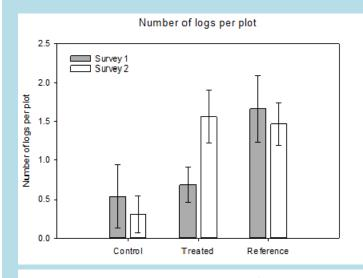
## Results: VOD (0-1m) increased significantly at restored sites

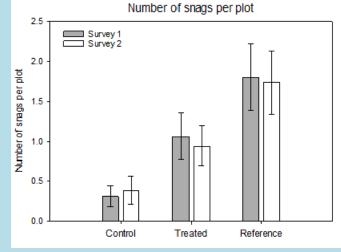






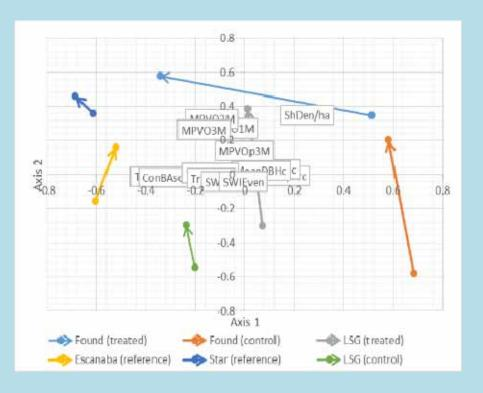
## Results: Logs increased on restored sites







### Nonmetric Multi-Dimensional Scaling Ordination shows restored plots becoming more like reference plots over time




- Reference lakes showed little change in habitat features
- Restored lakeshores displayed longer vectors & movement towards reference conditions
- This increase in similarity was associated with increasing similarity in visual obstruction and shrub and sapling density among treatments and reference lakes

## Summary

- These results suggest that changes in understory habitat conditions associated with restoration treatments may increase the similarity of habitat features for understory dwelling wildlife.
- Large structural changes (tree density, size, and diversity) will require more time, but improving understory conditions and diversity are a requisite first step.

## Recommendations for habitat restoration

- Future restoration consider increasing sapling densities comparable to references sites
- Augmentation of woody habitat
- Long term monitoring of restoration should be part of the restoration plan and strategies to further this goal should be tested.



#### Adding Downed Woody Material (DWM) to Lakeshore Restorations



## **Removal of DWM on Sandy Soils**



## **Woody Material Test Plots**





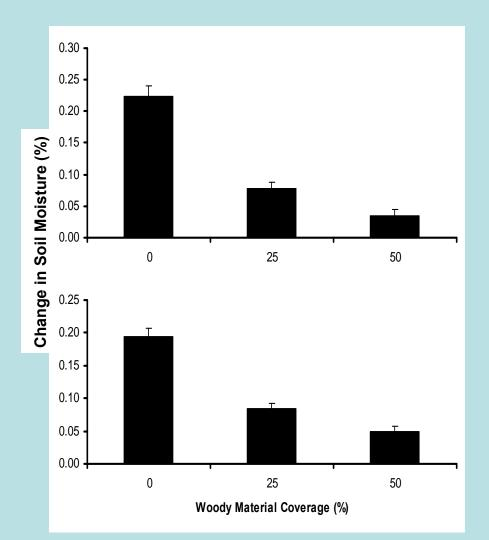




Photos by Dan Haskell

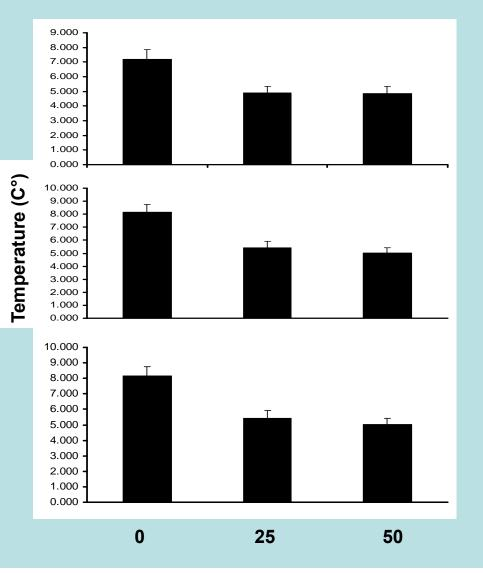
## **Soil Moisture Results**

- **July:** *n* = 25/treatment
- 0% DWM plots had higher % change in moisture.
- (P = <0.001)
- August: *n* = 34/treatment
- 0% DWM plots had higher % change in moisture.
- (P = <0.001)



## Difference Between High & Low Soil Temp

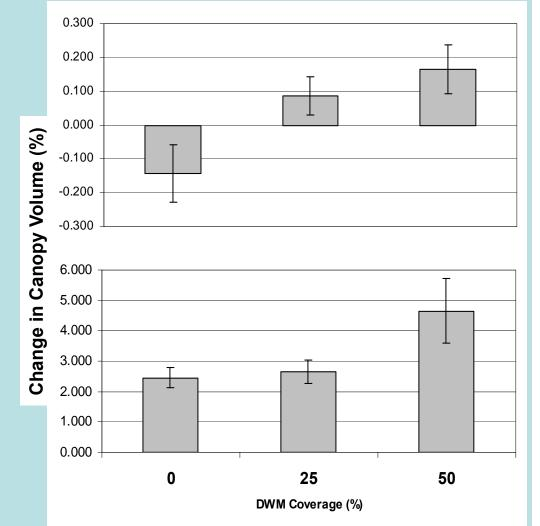
- June: 0% DWM plots had a greater difference in temp.
  (P = 0.005)
- July: 0% DWM plots had a greater difference in temp.
  (P = <0.001)</li>
- August: 0% DWM plots had a greater difference in temp.
  (P = <0.001)</li>



## Shrub Change in Canopy Volume (%)

- **Snowberry** (Symphoricarpos albus):
- negative growth in 0% DWM
  (P = 0.015)

- **Sweet Fern** (Comptonia peregrine):
- no significant difference (P = 0.264)




## **Discussion DWM**

- DWM lessened daily variation in soil temp and moisture
- DWM can improve growth of plants
- The addition of DWM should be considered in restoration project
- May take decades for DWM to occur naturally on human altered sites
- WOOD IS GOOD



#### Tree and Shrub comparison study > bare root gravel culture plants versus 3-5 gallon containers



Bare root is grown in an experimental gravel culture medium that is well-watered

Paired with container stock of same species

Planted in same shoreland area

Marked/tagged for long-term monitoring

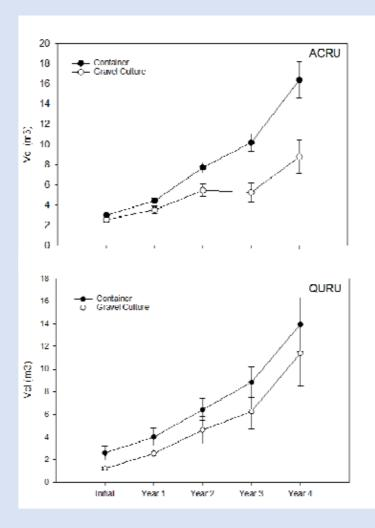
Pairs were followed 4-5 years for growth rates and survival

Will gravel culture materials be a more cost effective source for plantings with similar results as containerized plants?

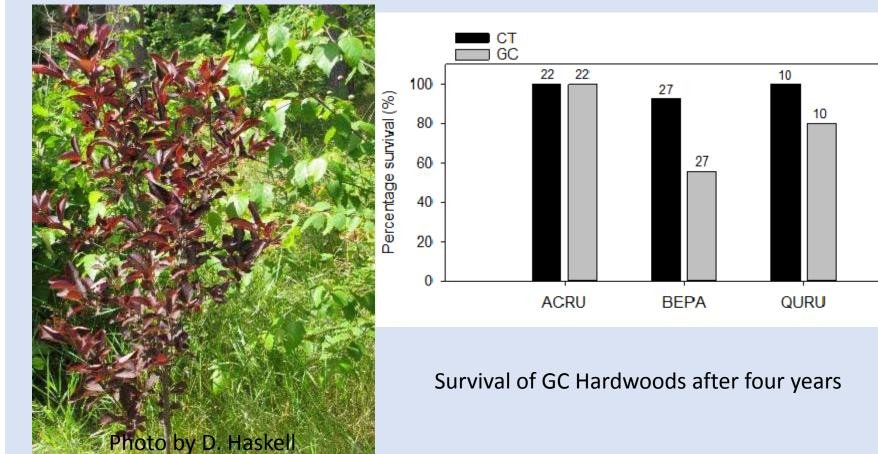
## Results: Hardwood GC vs CT Growth Rates

Haskell et al. In press. Restoring hardwood trees to lake riparian areas using three planting treatments. Restoration Ecology (accepted Feb.21, 2017)





# Results: Hardwood GC vs CT Survival



#### **Evaluation of Active vs. Passive Lakeshore Habitat Restoration: Crystal Lake Campground**



# Why Mow? Let it Grow!

A "no-mow" approach can be a great way to restore the shoreland. "No-mow" saves time, effort, and money. Native plants often grow in wet or shady areas. When mowing stops, native habitat returns.



Non-native plants can invade disturbed areas. They rob native plants of nutrients and light. Planting natives reduces the chance of invasion. "No-mow" areas should be monitored for invasive plants.





#### Other options:

"No-mow" is just one way to restore the shoreland. Some areas, such as thick lawns, require a little more preparation. Black plastic can act like an oven, burning out the existing grass. In some cases, an aquatic-safe herbicide is needed. Seeding or planting native species may quicken your results.

#### Did you know ...

80% of the plants and animals on the Endangered Species List live all or part of their lives near the shore. www Our Living Shore

# "Passive Restoration" With Fence and Irrigation




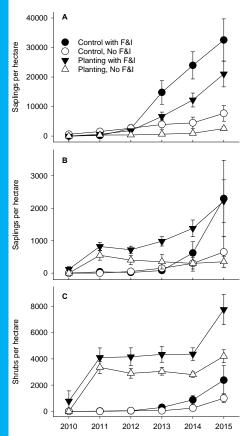
# "Active Restoration" with Fence & Irrigation



## **Crystal Lake Results**

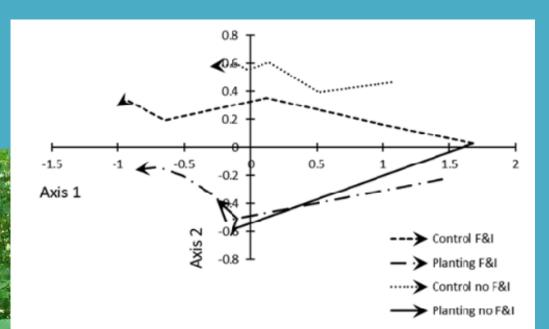
- If Seed Bank present a "natural recovery" can be efficient
- If a shrub component is desired than "active restoration" may be needed
- Irrigation & Fence should be used





Preliminary ordination analysis shows both passive and active restoration result in similar lakeshore habitat improvement over time - provided presence of a viable seed bank, deer fencing, and irrigation.






Photos by D. Haskell

# Bioengineering Techniques For Erosion Control

- Biologs
- EnviroLok Bags<sup>™</sup>
- Coconut Erosion Mat
- Sediment Logs
- Tree Drops
- Water Retention Ponds (Rain Gardens)

# Installation of Bio-Logs





# **Bio-logs One Year Later**






Photos by: D. Haskell

## Erosion control method > biologs / Enviro-lok® bags








# **EnviroLok™ Bags**



Photos A & B: before EnviroLok<sup>™</sup> bags were installed. Photos C & D: after EnviroLok<sup>™</sup> were installed on Moon Beach during the spring and summer of 2009.

# EnviroLok<sup>™</sup> Bags 2011

















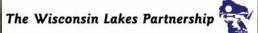


#### Wisconsin Lakeshore Restoration Project Conclusion

- Restoration increases habitat structure
- The addition of DWM positively influence plants
- Gravel Culture plants can be used in restoration projects
- Natural recovery can be a cost effective alternative
- Bioengineering reduces erosion
- Bridges gap between property owners and agency personnel
- Provides ecological and aesthetic value

## Before / after photos > Found Lake











## Before / after photos > North Lakeland Discovery Center 2009









# North Lakeland Discovery Center





# Shoreland numbers for Wisconsin

• 47,162,014 meters of shoreline on our inland lakes (data from WDNR Hydro IV database on 1:24,000 sources) or over 29,304 miles

 Shoreland restoration needs to be an available option for any Wisconsin landowner willing to give it a try





# Next Step – 2017 "Neighbor to Neighbor" Education and Outreach in Vilas County

#### MOON BEACH RESTORING OUR SHORE "Conservation is a state of harmony between man and land" Aldo Leopold on the Conservation Ethic During Spring and Summer of 2009, the 1,300 linear feet of shoreline that stretch out to Vesper Point underwent an "Extreme Makeover" of sorts. Shoreland restoration is a lake management practice that uses native trees, shrubs and groundcover to reduce lakeshore erosion and improve aquatic and wildlife habitat quality. As you walk the improved lakeshore path, take time to observe the flourishing native plants, trees and specialized erosion control materials. With time and monitoring, we should see a marked improvement in water quality, nesting birdlife, and breeding populations of native fish and amphibians on the shores of Moon Beach Camp. This restoration is a cooperative effort with Wisconsin DNR, Vilas Co. Land and Water Conserevation Dept., Alma Moon Lake Protection and Rehabilitation District as part of a multi-lake restoration and research project

Private sector partners are now ready to offer solutions to neighbors with lakeshore habitat restoration needs in the Northern Highlands.



#### Acknowledgements

Funding: WDNR, WDATCP, VCLWD, WSO, ESC, GSC Moon Beach Campers MTU Faculty, staff, and students Moon, Found, Lost, Little St. Germain property owners North Lakeland Discover Center Bird Club B. Hanson, P. Goggin, C. Scholl, M. Wagner, S. Dehne, T. Dalton, J. Wilson, G. Milanoski, M. Sheehan Field Tech: D. Drekich, C. Mehls, D. McGary, T. Armstrong, M, Pytleski, A. Komar, M. Ferge, J. Links, E. Delcamp, M. Boehmeer, E. Bowen, Quita, K. Merical, S. Simestad, A. Nachel, A. Bowen, C. Waas, K. Merical, N. Comar, K. Kelly, K. Genther, J. Hunter, J. Wheeler, C. Dexler, E.Collins, A Sharpe, A. Van Wagner, G. Brammer GIS: M. Woodford, B. Fevold UW-Trout & Kemp Research Stations Trout Lake WDNR Forestry Headquarters: S. Peterson, C. Hardin Marshfield Clinic Research Foundation Private Businesses: Hanson Garden Village, MK Landscaping, Wildwood Landscaping, Integrity Landscaping, Waldmann Construction, Green Lawn irrigation

# Questions?



Michigan Tech





Wiscensin Department of Agriculture, Trade and Consumer Protection









#### Lessons learned > landowners

 Written agreements, photographs, and detailed property maps are a key tool for working with landowners undertaking restoration projects

 Landowner maintenance of projects are vital to restoration success over the long-term

 Finding willing landowners to participate in the lakeshore restoration process is a continuing issue





## Lessons learned > plantings and watering

- Drought conditions through most of first season and part of the 2<sup>nd</sup> year as well
  - Some difficulty with access to water—had to pump from lake which made it more costly and time intensive
- The amount of time and resources needed to have adequate watering take place was underestimated
- Difficult site conditions harsh exposure, '*sugar*' sand soil, steep slopes (up to 45°)





Lessons learned > deer/rabbit browse protection - fencing & repellents

Protection of plants for 3-5 years with temporary fencing and repellents is essential to establishment of the native plantings









#### Lessons learned > costs

 Preliminary cost breakdowns are between ~\$50 and \$100 per linear foot of restored buffer back 35feet

• Costs in part dependent on the amount of involvement from landowners, staff labor support, who does the design work, erosion control installation, plantings, fence building, and watering regime over time

 Fencing and erosion control techniques can be costly and logistically challenging

•County cost-share programs and WDNR Lake Grant Program (lake protection/Healthy Lakes) can assist





#### Lessons learned > working with nurseries & contractors

 Building local expertise with nurseries and contractors for effective shoreland buffer designs and installations will be a continued priority







#### Lessons learned > working with nurseries & contractors

The importance of having enough native plant material available through local nurseries. Native, yet will tolerate tough conditions (hot, dry, sugar sand, shade, browsers)

2) Somewhere in presentation: acknowledgment of the amount of engineering expertise needed to design the installation some of the methods (bag walls, geogrid lifts, etc).

0780 photo is Hvam 2013. Photo 0725 – 0727 Krum 2013







Lessons learned in the art and science of intelligent tinkering on lakeshores:

• Landowners are essential to any restoration strategy; without willing lakeshore property owners, opportunities for rehabilitating lakeshore habitat are minimal. Within

the Northern Highlands, we found interest low among lake property owners. Finding local, on-lake champions of lakeshore rehabilitation work like lake association officers

or master gardeners can make for effective peer-to-peer learning and project buy-in. Two lakes involved with this project had less success with securing landowners because no effective local lake champion could be found to make the case for recruiting suitable lakeshore property owners.

• Natural resource educators, contractors, planners, and other consultants to these landowners need to be hands-on with their assistance. They must openly communicate with landowners to understand their vision for their lakeshore properties on access points, view corridors, plant selection, storage needs, landscaping preferences, and other facets of the project. For example, we need to meet landowners where their landscape values are, whether they champion a "messy look" closer to a wild lakeshore or a "tidy" aesthetic that might accentuate drifts of plants, delineated edgings, and lower growing native vegetation.

• Incorporating ecological design principles of water infiltration, retention, reuse, and flow control into our strategies with landowners pays dividends. This includes low impact development (LID) approaches and practices that are targeted to reduce runoff of water and pollutants like rain gardens and barrels, permeable pavements, green roofs, living walls, infiltration planters, drain systems, water bars, brush bundles, gutters, and cisterns.

• Finding erosion control solutions for landowners to challenges from ice heave and wave action are critical to success. This fact often brings willing landowners to the table for doing shoreland rehabilitation so we need to make sure we address these concerns effectively. Innovative advances in erosion control materials that meet state standards and codes can be found by partnering with land and water conservation departments, consultants, and others.

• Shoreland zoning and other regulatory instruments alone are not enough to protect lakeshore habitat. Lakes with minimum frontage lake lots at 200 feet versus 100 feet (or less) withstand the stressors of human disturbance more positively.

• Holistic and inclusive lake community partnerships can support lakeshore restoration work of all kinds. Be open to possible project helpers like lake organizations, scouting groups, master gardeners, churches and other community organizations.

• Lakeshore rehabilitation projects are good for local economies and small business owners. Expenditures from these lake projects provide income to area contractors, nurseries, landscapers, erosion control specialists, and others employed in facets of the work.

• Select native plant species that are proven work horses, namely sedges, grasses, and rushes. These soil-holding plants are important to the goal of restoring ecological functions to lakeshore areas and they can persist throughout the transition zone from upland areas to near-shore locations with wet feet.

• Upland species can be a challenge to get established without proper maintenance. The soil condition, aspect, and slopes should be considered when generating a plant list.

• Maintenance is a vital part of the process (i.e., monitoring for ample watering regimes; invasive species control needs; browse protection systems like spray deterrents,

temporary fencing, or motion-sensory sprinkler plans; proper dock storage; etc.).

• Degradation of lakeshore habitat cover is the most important stressor of lakes.

• At present, voluntary restoration of lakeshore habitat will likely have only a modest influence on watershed health. Even mandatory mitigation requirements wrapped up in local shoreland rules may only marginally increase participation. But when politically possible, shoreland rules or zoning that require lakeshore habitat conservation and restoration can perhaps provide the greatest benefit in the long term. Understanding more deeply and clearly the barriers landowners confront in ultimately accepting the practice of lakeshore habitat restoration and devising marketing strategies that utilize this information may also pay dividends in the future.

• Few wildlife survey results illustrate clear relations to restoration activities two to five years post restoration. It could be that: (1) the scale of restoration is too small to affect

change; (2) it is too early to anticipate change given the lack of development of habitat on the restored sites; (3) our survey techniques to date are not sensitive to real changes that may have occurred for birds, frogs, and small mammals; and/or (4) new surveys need to be implemented to measure change that occurs at the scale of our lakeshore restorations.

• Additional surveys need to be implemented to measure change that more likely occurs at the scale of our lakeshore restorations (e.g., pollinators; soil microbes/arthropods;

soil chemistry; fine woody material; root growth and depth; etc.).

#### Lessons learned / emerging conclusions / transferability

- A holistic partnership involving a myriad of agencies, people and talents is crucial to our success;
- A formalized and significant watering regime during the first growing season initially took a lot of time and effort (I.E., portable pumps; drought conditions; sugar-sand
- soils; water sources; etc.)-increased emphasis has been put on watering systems, planning, and long-term maintenance;
- Preliminary cost breakdowns are ~\$50 to \$100 per linear foot of restored buffer back 35 feet depending on the involvement level of the landowners, staff support, planting labor, watering, etc.
- Biocontrol and erosion control techniques can be costly and logistically challenging;
- Landowners are vital to making this partnership work over the ten-year period of the study;
- Creating a reliable funding mechanism for the ten-year duration of the study between multiple agencies is an ongoing hurdle to overcome;
- Finding willing landowners to participate in the lakeshore restoration process is a continuing concern;
- We know that 200 ft. [or greater] lot sizes typically provide landowners with enough room to live on the lake comfortably while still maintaining adequate wildlife habitat and suitable water quality;
- Fencing native plantings is crucial to allowing the plants the opportunity to establish viable roots that can resist heavy browsing pressure from deer, rabbits, and other critters;
- Building local expertise with contractors and nurseries for effective shoreland buffer designs and installations will be a priority into the future;
- A higher diversity of mammals is being detected on low-development lakes when compared to high-development lakes--coyotes were the most numerous species detected with the majority encountered on low-development lakes--white-tailed deer and red fox were more abundant on high-development lakes--high-development lakes are having a negative effect on the mammal community in this area;
- Baseline data for bird and small mammal community diversity and abundance and on vegetation structure is being collected over the long-term study; and
- Peer-to-peer educational techniques and communication methods can be an effective strategy for fostering behavior change and achieving project buy-in by shoreland property owners engaged in the study.